APPENDIX D ST. JOSEPH STREET – 5^{TH} TO EAST BOULEVARD







Felsburg Holt & Ullevig

imes Pedestrian

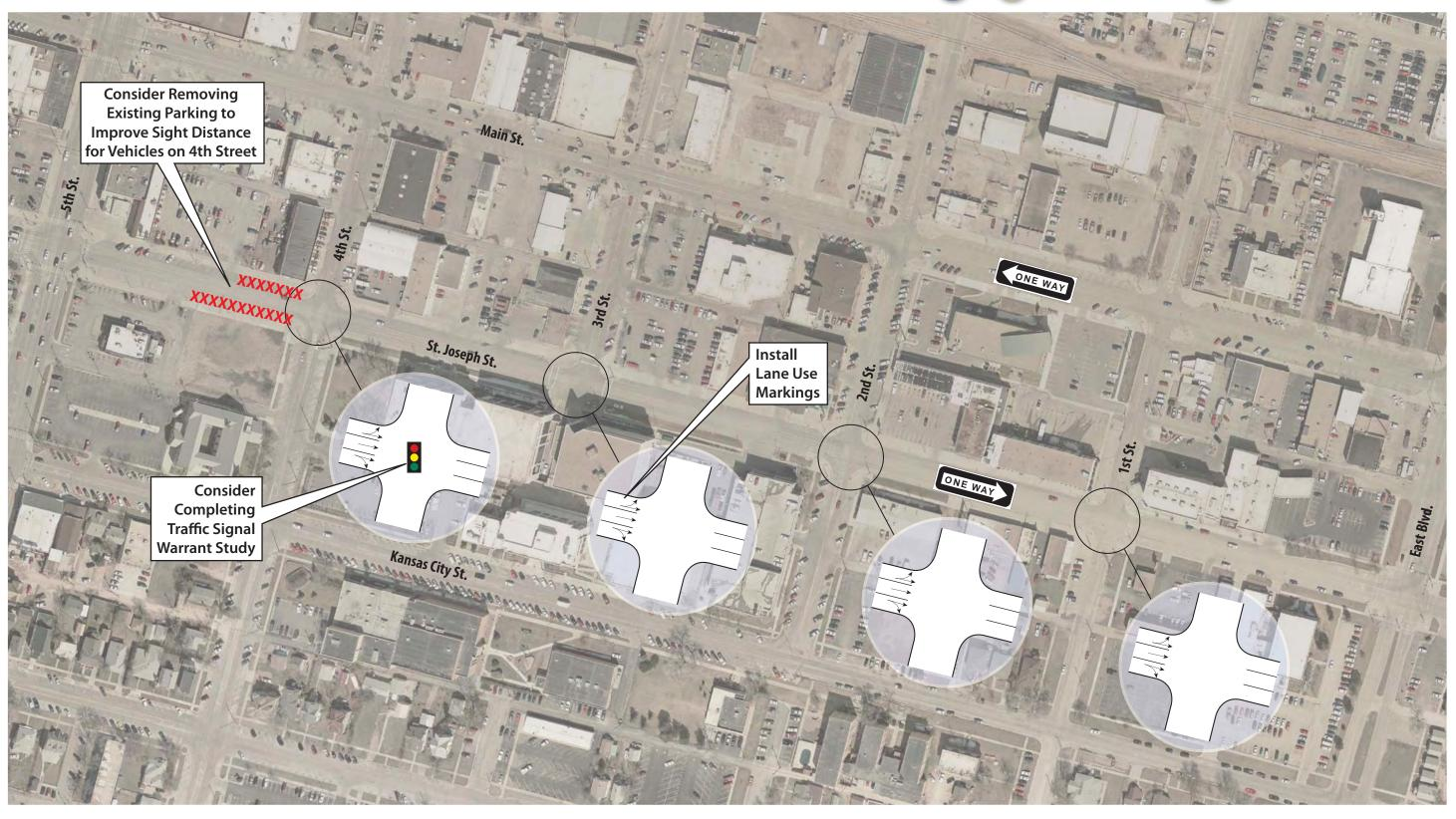
× Bicycle

Rock/Boulder

NORTH

Saint Joseph Street -5th Street to East Boulevard

Arterial Street Safety Review and Recommendation



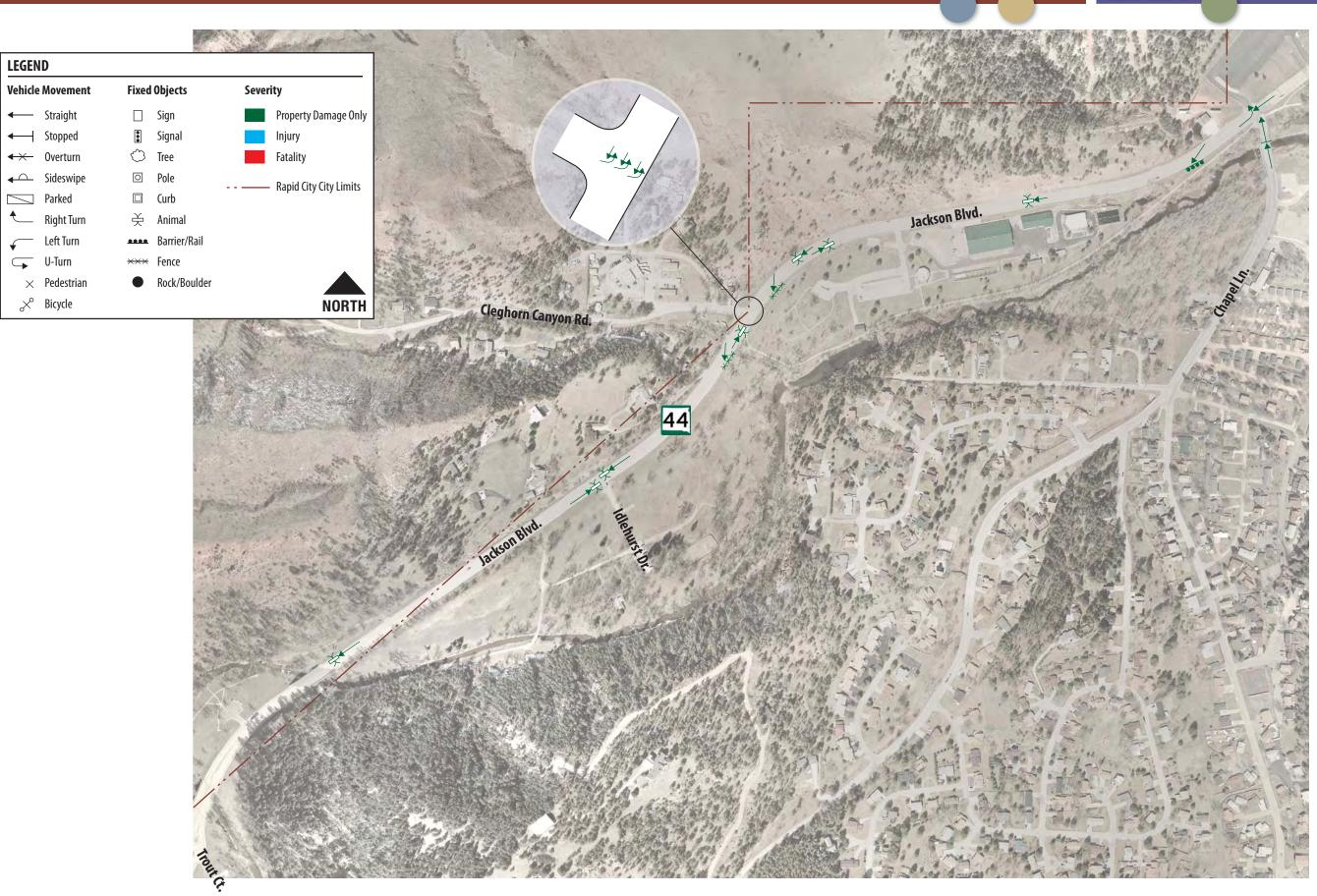


Felsburg Holt & Ullevig

Concept for Segment 3 Saint Joseph Street -5th Street to East Boulevard

APPENDIX E JACKSON BOULEVARD – CITY LIMIT TO CHAPEL LANE





Arterial Street Safety Review and Recommendation

City of Rapid City and Rapid City Area MP

SD 44 (Jackson Boulevard) -City Limit to Chapel Lane



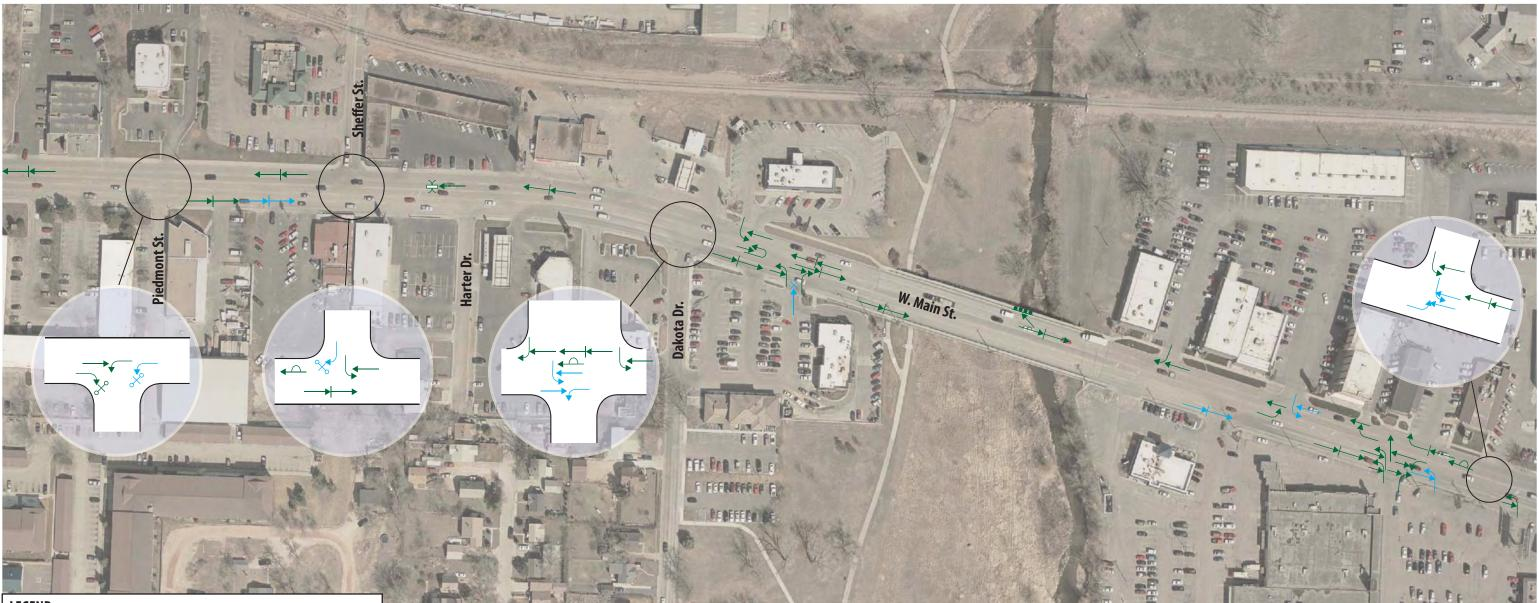


Felsburg Holt & Ullevig

Concept for Segment 4 SD 44 (Jackson Boulevard) -City Limit to Chapel Lane APPENDIX F WEST MAIN STREET – SHERIDAN LAKE TO MOUNTAIN VIEW







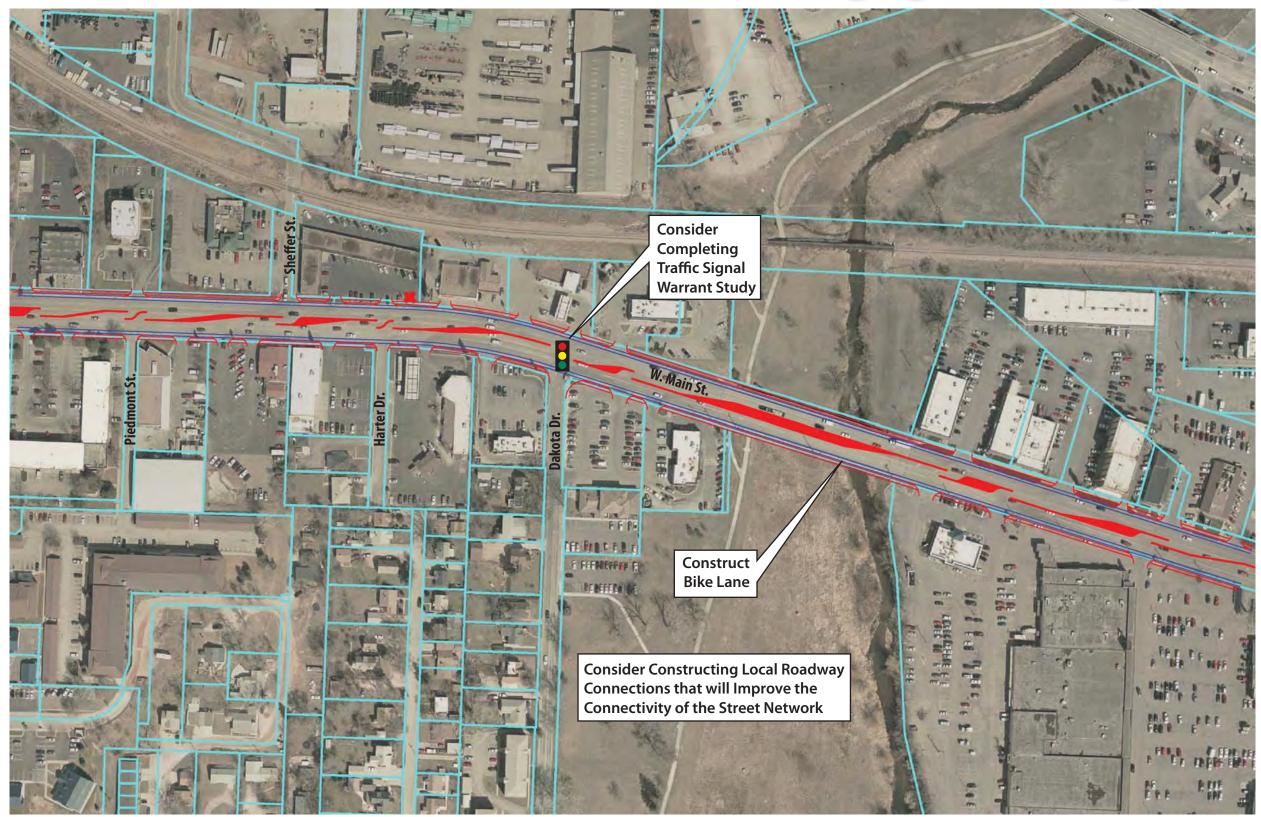
LEGEND

Vehicle Movement		Fixed	Fixed Objects		Severity	
	Straight		Sign		Property Damage Only	
←	Stopped	•	Signal		Injury	
▲ ×−	Overturn	\bigcirc	Tree		Fatality	
▲ ←	Sideswipe	0	Pole			
	Parked		Curb			
•	Right Turn	Ķ	Animal			
	Left Turn		Barrier/Rail			
	U-Turn	***	Fence			
×	Pedestrian		Rock/Boulder			
×	Bicycle				NORTH	

Segment 5 W. Main Street -Sheridan Lake Road to Mountain View Road

10-160 10/06/11







Felsburg Holt & Ullevig

City of Rapid City and Rapid City Area MPO

Concept for Segment 5 W. Main Street -Sheridan Lake Road to Mountain View Road