(Fiscal Years 2006-2010)

Prepared By:

Rapid City Transportation Planning Division

In Cooperation With:

Rapid City Public Works Department
Pennington County Highway Department
Meade County Highway Department
City of Box Elder
Black Hills Council of Local Governments
South Dakota Department of Transportation
Federal Highway Administration
Federal Transit Administration

Preparation of this document has been financed in part with Metropolitan Planning funds from the Federal Highway Administration

> Final Report August, 2005

RAPID CITY AREA TRANSPORTATION IMPROVEMENT PROGRAM

(Fiscal Years 2006 - 2010)

TABLE OF CONTENTS

		<u>Page</u>
Abbrev	viations Used in this Document	iii
Metrop	politan Transportation Planning Process Certification	v
l.	INTRODUCTION	
	A. Transportation Improvement Program	1
	B. Transportation Improvement Program in Perspective	2
II.	IDENTIFYING, EVALUATING AND SELECTING CANDIDATE PROJECTS	
	A. Project Selection and Prioritization	2
	B. Financial Constraint	3
III.	FUGITIVE DUST CONTROL	12
IV.	RECOMMENDED PROJECTS AND PROGRAMS	15
V.	LIST OF PROJECTS	15
	RAPID CITY REGIONAL AIRPORT FIVE-YEAR CIP PROGRAM	17
	PUBLIC TRANSPORTATION PROJECTS Rapid City Public Transportation Public Transportation - Private Non-Profit Org	
	STREET AND HIGHWAY PROJECTS	
	Interstate 3-R Roadway Program	22 23 24 25

V. LIST OF PROJECTS (con't)

HIGHWAY SAFETY/TRAFFIC ENGINEERING, RAILROAD CROSSING PROTECTION

		Railroad Crossing Improvement Projects	27
		Urban Systems Projects (STP)	
		Roadway Safety Improvement Projects	28
		Contract Surface Treatment Projects	
		County Secondary and Off Systems Projects	
		Unclassified High Priority Local Projects	
		Transportation Enhancement Projects	
		State Secondary Construction/Reconstruction Projects	
		Local Funding/Other	31
	ME	EADE COUNTY 2006 CONSTRUCTION PROGRAM	32
	PE	NNINGTON COUNTY FIVE-YEAR CONSTRUCTION PROGRAM	
		2006-2010 Project List	33 33
	RA	PID CITY CAPITAL IMPROVEMENTS PROGRAM	
		2005-2009 Capital Improvements Program Map	
VI.	APPE	NDIX	
	A.	Rapid City Air Quality Ordinance	A-1
	B.	Pennington County Air Quality Ordinance #12, Revised	B-1

RAPID CITY AREA TRANSPORTATION IMPROVEMENTS PROGRAM

(Fiscal Years 2006 - 2010)

- ABBREVIATIONS USED IN THIS DOCUMENT -

3-R Relates to either the interstate maintenance project funding category or the state

system structure funding category (Resurfacing, Restoration and Rehabilitation)

provided by the DOT under the terms of the ISTEA of 1991.

ADA Americans with Disabilities Act of 1990. Mandates changes in building codes,

transportation, and hiring practices to prevent discrimination against persons with disabilities. This act affects all existing and new public places, conveyances, and employers. The significance of ADA in transportation will be most obvious in transit

operations, capital improvements, and hiring practices.

CAAA Clean Air Act Amendments of 1990

C & G Curb and Gutter

CY Calendar Year

DM&E Dakota Minnesota and Eastern Railroad

DOT United States Department of Transportation

EPA United States Environmental Protection Agency

FAUS Federal-Aid Urban Systems Funds. Designated Federal-Aid routes within urban

areas (5,000 or more population). Projects and priorities are established by each urban area. FAUS projects were funded at approximately 78% federal and 22%

state. FAUS funds were replaced by STP funds under ISTEA.

FHWA Federal Highway Administration

FTA Federal Transit Administration

FY Fiscal Year

ISTEA Intermodal Surface Transportation Efficiency Act of 1991

MPO Metropolitan Planning Organization

NHS National Highway System

PCCP Portland Cement Concrete Pavement

PL Metropolitan Planning Funds. Highway Trust Funds which have been set aside for

transportation planning activities in Urbanized Areas. Funding is on an 81.95% -

18.05% federal/local basis.

ABBREVIATIONS USED IN THIS DOCUMENT (Cont.)

RACT Reasonable Available Control Technologies which have been established by the

EPA.

RCATPP Rapid City Area Transportation Planning Process. The local cooperative

transportation planning program.

ROW Right-Of-Way

SEC 5307 Federal Program for capital improvements, i.e. terminals, shelters, mechanical

equipment other than buses, computers, office equipment, etc. These funds, formerly known as Section 9 funds, have been available since FY 1984 through the Urban Mass Transportation Act of 1964 as amended by the Federal Transit Act of 1991. They provide resources for planning, capital and operating assistance. The match on planning and capital is 80% federal and 20% local; while the operating

subsidy is 50% federal and 50% local.

SEC 5310 These funds, formerly known as Section 16 funds, are available through the Urban

Mass Transportation Act of 1964 as amended. This authorizes capital grants to non-profit organizations to assist in providing transportation for the elderly and the handicapped. FTA provides 80% of the costs for equipment, and the 20% match

must come from other than federal funds.

SDDOT South Dakota Department of Transportation

STIP State Transportation Improvement Program

STP Surface Transportation Program

TEA-21 Transportation Equity Act for the 21st Century. This five-year highway bill was

approved in June of 1998, and carries on the ISTEA emphasis towards a balanced transportation system, including public transit, bicycle and pedestrian modes, and

environmental and social consequences.

TIP Transportation Improvement Program

METROPOLITAN TRANSPORTATION PLANNING PROCESS CERTIFICATION

In accordance with 23 CFR 450.334, the South Dakota Department of Transportation and the Rapid City Area Metropolitan Planning Organization for the Rapid City urbanized area hereby certify that the transportation planning process is addressing the major issues in the metropolitan planning area and is being conducted in accordance with all applicable requirements of:

- I. 49 U.S.C. Section 5323(k), 23 U.S.C. 134;
- II. Title VI of the Civil Rights Act of 1964 and the Title VI Assurance executed by each State under 23 U.S.C. 324 and 29 U.S.C. 794;
- III. Section 1101 of the Transportation Equity Act for the 21st Century (Pub. L. 105-178) regarding the involvement of disadvantaged business enterprises in the FHWA and the FTA funded project (Sec. 105 (f), Pub. L. 97-424, 96 Stat. 2100, 49 CFR part 23);
- IV. The provision of the Americans With Disabilities Act of 1990 (Pub. L. 101-336, 104 Stat. 327, as amended) and the U.S. DOT implementing regulation;
- V. The provision of 49 CFR part 20 regarding restrictions on influencing certain activities; and
- VI. Sections 174 and 176 (c) and (d) of the Clean Air Act as amended (42 U.S.C. 7504, 7506 (c) and (d)). (Note -- only for Metropolitan Planning Organizations with non-attainment and/or maintenance areas within the metropolitan planning area boundary)

Rapid City Area Metropolitan Planning Organization	South Dakota Department of Transportation
Signature	Signature
Printed name	Printed Name
Title	Title
Date	 Date

RAPID CITY AREA TRANSPORTATION IMPROVEMENT PROGRAM

(Fiscal Years 2006 - 2010)

I. INTRODUCTION

A. <u>The Transportation Improvement Program</u>

A Transportation Improvement Program (TIP) is a staged, multi-year program of transportation improvements including highway and transit projects. The TIP is a five (5) year priority list, including a financial plan. The Metropolitan Planning Organization (MPO) and the State Department of Transportation (SDDOT) cooperate in project selection. All projects funded by the Transportation Equity Act for the 21st Century (TEA-21) must be included in the TIP.

The TIP should contain at least the following basic elements:

- 1. Identification of the project;
- 2. Estimated total cost and amount of federal funds proposed to be obligated during the program period;
- Proposed source of federal and non-federal matching funds;
- 4. Identification of the recipient and, state and local agencies responsible for carrying-out the project;
- 5. A priority list of projects and project segments; and,
- 6. A financial plan.

The TIP is a "living" document. It can be amended with the approval of the Executive Policy Committee and Technical Coordinating Committee. The TIP focuses on projects that will require five (5) or less years to implement. Within the first three (3) years of the TIP, projects may be delayed or accelerated according to present needs, without requiring an amendment. This flexibility provides coordination among local and state agencies, saves money and decreases disruptions to the transportation system. The TIP is evaluated at year-end, and an annual increment of improvements is added to maintain a full multi-year program.

The TIP does not constitute an appropriation of funds, nor does it replace the normal funding program. The TIP is intended to serve as a fiscal management tool to assist state and local agencies in matching needs with resources. All projects eligible for placement in the TIP must be selected from an approved Long Range Transportation Plan.

In developing the program, the MPO shall provide citizens, affected public agencies, representatives of transportation agency employees, other affected employee representatives, private transportation providers, and other interested parties a reasonable opportunity to comment on the proposed program. Because public involvement is a very important component of the TIP process, the public is given several opportunities to comment. The TIP is brought before the Rapid City Planning Commission, the Rapid City Council, and the Metropolitan Planning Organization committees. Public notices are printed in the local newspaper for all of the above meetings, and special public meeting notices are printed specifically for review of the TIP before the Metropolitan Planning Organization committees. The public is given the opportunity to comment in person at the meetings or submit comments during a specified comment period. Responses are made in reply to any comment received, and significant

comments are discussed between the Staff involved in the TIP process and ultimately the MPO committees for further discussion.

B. <u>The Transportation Improvement Program In Perspective</u>

TEA-21 projects in urbanized areas must be included in a TIP which is based on a continuing, comprehensive planning process carried on cooperatively by the state and local communities. The rationale for requiring a TIP can be summarized in three (3) key points.

- 1. Transportation issues should be approached in a comprehensive fashion with participation from all affected parties;
- 2. A systematic, comprehensive approach to planning and initiating transportation improvements assists decision-makers in determining the location, timing and financing of needed improvements; and,
- A cooperatively developed program of transportation improvements should facilitate the coordination of public and private improvements thereby eliminating duplication of effort and expense. The TIP development provides local officials and the general public the opportunity to identify, evaluate, and select shortrange community transportation improvements.

The Rapid City Area TIP includes all identifiable transportation related improvement projects that may be undertaken in the planning area over the next five (5) years. Emphasis has been on area needs stated in the Long Range Transportation Plan. The guiding principle used in developing the Rapid City Area TIP was that: "the document should be a comprehensive transportation planning and fiscal management tool designed to assist state and local officials in the task of matching needed transportation improvements with available resources to accomplish the community's transportation goals as efficiently and effectively as possible".

II. IDENTIFYING, EVALUATING AND SELECTING CANDIDATE PROJECTS

A. <u>Project Selection And Prioritization</u>

Candidate improvement projects were identified by the appropriate local and state staffs with input from elected officials, private transportation carriers, and the Citizen's Advisory Committee. This input was utilized in developing a Long Range Transportation Plan. Only projects identified in the approved Long Range Transportation Plan are selected as potential TIP projects.

The evaluation of candidate improvement projects and the selection of those to be included in the FY 2006-2010 TIP was based on the following considerations:

- Prioritization of Projects: Candidate projects are prioritized to assess the relative importance of the projects, and to determine the appropriate year for project initiation. Consideration was given to compatibility with adopted community goals and objectives. Priority was given to those projects and programs, which have been documented as needs in recently completed transportation plans or studies.
- 2. Economic Feasibility of Project: This phase of the process consisted of an evaluation of the cost of each project relative to the community's "total" transportation needs and

resources. The financial plan demonstrates what funding source will be utilized, and ensures adequate fund allocation to secure all selected projects.

3. Other considerations: These considerations included a subjective assessment of the potential environmental, social and energy related impacts of the candidate projects. Such concerns or impacts have been documented in the Long Range Transportation Plan. Finally, state projects were examined so that local projects could be coordinated.

In terms of selecting a project for construction, TEA-21 provides additional flexibility within the period of the first three (3) years. Any projects identified within the initial three (3) year period may be accelerated or moved back based on current funds, needs or priorities. If a newly identified project is to be considered for placement in the TIP, then it must be presented to the transportation planning committees for approval. If approved, an amendment is then placed on the existing TIP to identify the new project.

B. <u>Financial Constraint</u>

TEA-21 requires that Metropolitan Planning Organization (MPO) Transportation Improvement Program be financially constrained and include a financial plan which demonstrates that funding is available for programmed projects. The Rapid City Area Transportation Improvement Program has been developed to meet this requirement, and outlines the available funding in the respective project categories.

All projects sponsored by the City of Rapid City are excerpts from the City's Capital Improvement Program. The CIP is a five-year plan for construction and infrastructure improvements and a committee develops and administers the plan. The five-year plan is revised and updated annually. Streets and Drainage, Government Buildings and the Parks and Recreation Subcommittees submit their requested five-year plan to the CIP Committee. The Committee reviews the requests and formulates the five-year plan based on available funding and priority. The plan is then presented to the Mayor, Planning Commission and City Council for approval. The City of Rapid City Capital Improvements Projects as they relate to transportation are found on Pages 29-31. The City has identified the following funding sources as part of the CIP planning process:

- 1. **Assessments** Cost recoveries levied against real property based upon the cost of improvements made by the city.
- 2. **Bond funds** Funds derived from the issuance of general obligation or revenue bonds by the City. These bonds constitute an obligation of the city to repay principal and interest over a specified number of years from general or other revenues of the City.
- 3. **Enterprise Funds** Cost recoveries from user fees or surcharges against real property based upon the cost of improvement by the City. These costs are charged within a specific enterprise fund (water, wastewater, landfill, etc.).
- 4. **Federal Funds** Grants or loans from the federal government which are required to be used for specific purposes or projects.
- 5. **General Fund** The fund used to account for all financial resources, except those required to be accounted for in another fund. The City's general fund accounts for revenues and expenditures of general property taxes, first penny sales tax, licenses and permits, etc.

- 6. **Other Funds** Special revenue or trust funds that account for revenues restricted for specific purposes.
- 7. **State Funds** Grants or loans from the State of South Dakota for specific purposes or projects.
- 8. **Sales Tax (2nd Penny)** An additional one percent tax levied on gross receipts of retail business and service within the City's jurisdiction that may be used for specific purposes, primarily capital improvement projects and debt retirement.
- 9. **Tax Increment Financing** Financing used to fund public investments in an area by capturing, for a time, all of the increased property tax revenue that results when public investment stimulates private investment.
- 10. **Infrastructure Development Partnership Fund** Financing used to fund public improvements, including sewer and water system improvements, storm drainage improvements, street construction or street improvements and other public improvements.

Projects programmed for the upcoming year (2006) will be adopted as a part of the City budget. Projects scheduled for subsequent years (2007-2010) are tentatively programmed for implementation in those respective years. All projects beyond the current year are subject to annual review.

Figure 1 – City of Rapid City Projected Funding Sources

Fund	2005	2006	2007	2008	2009	Total
Vision 2012 Program	\$3,930,102				(1)	\$3,930,102
STCM Streets (301)	\$649,860	\$400,000	\$400,000	\$400,000	\$400,000	\$2,249,860
Sewer Enter. (833)	\$2,741,753	\$1,831,150	\$2,024,000	\$2,094,200	\$907,300	\$9,598,403
Sewer Enter. Expansion	\$324,706	\$350,000	\$190,000	\$850,000	\$150,000	\$1,864,706
Streets (8910)	\$5,744,008	\$2,809,900	\$4,021,000	\$4,226,500	\$3,913,500	\$20,714,908
Drainage (8911)	\$3,640,054	\$2,552,200	\$2,574,000	\$2,267,700	\$2,136,000	\$13,169,954
Parks & Rec. (8912)	\$482,014	\$368,095	\$399,212	\$480,387	\$390,000	\$2,119,708
MIP/OTD/RR (8913)	\$245,500	\$108,000	\$124,600	\$100,000	\$100,000	\$678,100
Govt Bldgs (8915)	\$892,250	\$170,000	\$170,000	\$100,000	\$100,000	\$1,432,250
General Fund	\$45,000					\$45,000
Omaha Project (8917)	\$120,430					\$120,430
Bonds/SRF Loans (933)	\$3,500,000	\$6,785,000	\$13,700,000	\$1,050,000	\$1,300,000	\$26,335,000
Water Enter. (933)	\$4,578,313	\$3,831,100	\$3,280,000	\$3,169,400	\$1,286,000	\$16,144,813
Water Enter. Expansion	\$1,905,206	\$1,088,500	\$1,285,000	\$280,000	\$297,000	\$4,855,706
Grants / Donations	\$520,000					\$520,000
Non-City funds	\$1,449,615	\$250,000	\$39,000	\$450,000		\$2,188,615
Other City Funds	\$220,000	\$220,000	\$220,000	\$220,000	\$150,000	\$1,030,000
SAB 28 - Assessments	\$586,000					\$586,000
STP (Urban Systems)	\$2,443,150	\$1,238,150	\$1,353,000	\$1,273,000	\$1,948,000	\$8,255,300
South Dakota DOT	\$21,979,644	\$22,276,000	\$22,424,000	\$83,700	\$22,575,700	\$89,339,044
SDDOT-RD Swap Funds	\$1,339,000					\$1,339,000
Undetermined Funding	\$1,500,000	\$8,074,000	\$460,000	\$2,190,000	\$22,000	\$12,246,000
Total	\$58,836,605	\$52,352,095	\$52,663,812	\$19,234,887	\$35,675,500	\$218,762,899

⁽¹⁾ Allocation of 2012 funds has not been completed as of June 15, 2005.

Over \$218 million is scheduled to finance the City's CIP during the next five years, with more than 50% of the budgeted funds invested on street, infrastructure, and utility improvements. Expanded use of the one-percent capital improvement sales tax will finance not only street and related utility improvements, but also serve several projects designed to improve the quality of life in Rapid City. The projected annual funding sources for the City of Rapid City's Capital Improvements Plan identified in the 2006-2010 TIP (pages 35-38), as well as the City's local match for the MPO TIP Projects, are listed above in Figure 1. Out of the \$34.5 million allocated toward transportation projects, adequate funds have been committed to fund the City's local match for transportation projects.

Figure 2 below identifies the transportation expenditures within Rapid City, including both MPO TIP projects and the City's CIP projects. A comparison between Figure 1 and Figure 2 identifies an adequate funding level for the transportation projects within the City's total Capital Improvements Program.

Figure 2 – MPO TIP and City of Rapid City CIP 2006-2010 Transportation Expenditures

Year	MPO TIP Projects	City of Rapid City CIP Projects	Proposed Transportation Expenditures
2006	\$39,880,000	\$5,470,000	\$45,350,000
2007	\$41,676,000	\$6,719,600	\$48,395,600
2008	\$8,460,000	\$6,594,200	\$15,054,200
2009	\$26,637,000	\$6,149,500	\$32,786,500
2010	\$8,653,000	\$6,395,480	\$15,048,480

Pennington County presently receives funding from the following sources: Intergovernmental Revenue, Charges for Goods and Services, and Miscellaneous Revenue. Pennington County has committed funds to those County Secondary and Off System Projects (SDDOT) listed within this TIP. Pennington County's local match of \$138,000 for 2006, shall be derived from the Pennington County Road and Bridge Fund and the County's local match of \$75,000 for 2009 will come from County Unobligated Reserves. The Pennington County Five-Year Construction Program for 2006-2010 and 2012-2014 are included on page 33.

Meade County presently receives funding from the following sources: Intergovernmental Revenue, Charges for Goods and Services, and Miscellaneous Revenue. Meade County has committed funds to those street improvements listed within this TIP and the funding shall be derived from the Meade County Road and Bridge Fund. Meade County's 2006 Construction Program is included on Page 32.

Figure 3 identifies the South Dakota Department of Transportation's Comparison of Estimated Funding for Fiscal Years 2006, 2007 and 2008 by project category. Figure 4 provides a graphical representation of the estimated funding versus available program funding for the Rapid City Metropolitan Organization Projects.

Figure 3

FROM THE SOUTH DAKOTA DEPARTMENT OF TRANSPORTATION TENTATIVE 2006-2010 STIP COMPARING RAPID CITY'S MPO PROJECTS TO ESTIMATED FUNDS

CATEGORY	INTE	RSTATE		NHS		STP	BF	RIDGE		RSI	S	TATE	L	OCAL	Т	OTAL
INTERSTATE	\$	17.664									\$	1.755			\$	19.419
MAJOR ARTERIAL CONST/RECONST	$+^{\Psi}$	17.004			\$	4.071					\$	0.897			\$	4.968
MAJOR ARTERIAL RESURFACING			\$	0.796	\$	0.254					\$	0.231			\$	1.281
MINOR ARTERIAL CONST/RECONST			Ψ	0.750	\$	1.646					\$	0.363			\$	2.009
MINOR ARTERIAL RESURFACING					\$	2.852					\$	0.628			\$	3.480
STATE SECONDARY CONST/RECONST					\$	0.738					\$	0.162			\$	0.900
STATE SECONDARY RESURFACING					Ψ	0.700					Ψ	0.102			\$	-
BRIDGE REPLACEMENT							\$	1.635			\$	0.659			\$	2.294
STATE TRUNK 3-R STRUCTURES	+						Ψ	1.000			Ψ	0.000			\$	-
EASTERN DAKOTA EXPRESSWAY	+														\$	_
GRAVEL STOCKPILES	+														\$	_
RAILROAD CROSSING	+														\$	_
URBAN SYSTEMS															\$	
ROADWAY SAFETY IMPROVEMENT									\$	3.917	\$	0.254			\$	4.171
ACCIDENT PREVENTION									Ψ	0.017	Ψ	0.204			\$	-
CONTRACT SURFACE TREATMENT	+														\$	_
RECREATIONAL TRAILS PROGRAM	+														\$	
GAME, FISH AND PARKS															\$	_
SCENIC BYWAYS															\$	
COUNTY SECONDARY AND OFF SYSTEM							\$	0.218					\$	0.055	\$	0.273
SPECIAL PROJECTS	1						Ψ	0.210					Ψ	0.000	\$	-
ECONOMIC DEVELOPMENT															\$	
ENHANCEMENT PROJECTS					\$	0.367							\$	0.083	\$	0.450
TOTAL PROGRAMMED	\$	17.664	\$	0.796	\$	9.928	\$	1.853	\$	3.917	\$	4.949	\$	0.063	\$	39.245
ESTIMATED FUNDS	\$	17.664	\$	0.796	\$	9.928	\$	1.853	\$	3.917	\$	4.949	\$	0.138	\$	39.245
ESTIMATED FUNDS	Φ	17.004	Φ	0.796	Φ	9.926	Ф	1.003	Ф	3.917	Φ	4.949	Φ	0.136	Φ	39.243

Figure 3

FROM THE SOUTH DAKOTA DEPARTMENT OF TRANSPORTATION TENTATIVE 2006-2010 STIP COMPARING RAPID CITY'S MPO PROJECTS TO ESTIMATED FUNDS

CATEGORY	INTE	RSTATE	N	HS	STP	BF	RIDGE	RSI	S	TATE	LC	CAL	T	OTAL
INTERSTATE	\$	26.538							\$	2.635			\$	29.173
MAJOR ARTERIAL CONST/RECONST					\$ 3.116				\$	0.686			\$	3.802
MAJOR ARTERIAL RESURFACING													\$	-
MINOR ARTERIAL CONST/RECONST					\$ 3.280				\$	0.722			\$	4.002
MINOR ARTERIAL RESURFACING													\$	-
STATE SECONDARY CONST/RECONST													\$	-
STATE SECONDARY RESURFACING													\$	
BRIDGE REPLACEMENT						\$	0.247		\$	0.062			\$	0.309
STATE TRUNK 3-R STRUCTURES													\$	-
EASTERN DAKOTA EXPRESSWAY													\$	-
GRAVEL STOCKPILES													\$	-
RAILROAD CROSSING													\$	-
URBAN SYSTEMS									\$	1.300			\$	1.300
ROADWAY SAFETY IMPROVEMENT								\$ 1.746	\$	0.194			\$	1.940
ACCIDENT PREVENTION													\$	-
CONTRACT SURFACE TREATMENT													\$	-
RECREATIONAL TRAILS PROGRAM													\$	-
GAME, FISH AND PARKS													\$	-
SCENIC BYWAYS													\$	-
COUNTY SECONDARY AND OFF SYSTEM					\$ 0.942				\$	0.208			\$	1.150
SPECIAL PROJECTS													\$	-
ECONOMIC DEVELOPMENT													\$	-
ENHANCEMENT PROJECTS													\$	-
TOTAL PROGRAMMED	\$	26.538	\$	-	\$ 7.338	\$	0.247	\$ 1.746	\$	5.807	\$	-	\$	41.676
ESTIMATED FUNDS	\$	26.538	\$	-	\$ 7.338	\$	0.247	\$ 1.746	\$	5.807	\$	-	\$	41.676

Figure 3

FROM THE SOUTH DAKOTA DEPARTMENT OF TRANSPORTATION TENTATIVE 2006-2010 STIP COMPARING RAPID CITY'S MPO PROJECTS TO ESTIMATED FUNDS

CATEGORY	INTE	RSTATE	N	HS	STP	BRID	GE	RS	SI	S	ГАТЕ	L	OCAL	T	OTAL
INTERSTATE	\$	6.604								\$	0.656			\$	7.260
MAJOR ARTERIAL CONST/RECONST														\$	-
MAJOR ARTERIAL RESURFACING														\$	-
MINOR ARTERIAL CONST/RECONST														\$	-
MINOR ARTERIAL RESURFACING														\$	-
STATE SECONDARY CONST/RECONST														\$	-
STATE SECONDARY RESURFACING														\$	-
BRIDGE REPLACEMENT														\$	-
STATE TRUNK 3-R STRUCTURES														\$	-
EASTERN DAKOTA EXPRESSWAY														\$	-
GRAVEL STOCKPILES														\$	-
RAILROAD CROSSING					\$ 0.135							\$	0.015	\$	0.150
URBAN SYSTEMS										\$	1.200			\$	1.200
ROADWAY SAFETY IMPROVEMENT														\$	-
ACCIDENT PREVENTION														\$	-
CONTRACT SURFACE TREATMENT														\$	-
RECREATIONAL TRAILS PROGRAM														\$	-
GAME, FISH AND PARKS														\$	-
SCENIC BYWAYS														\$	-
COUNTY SECONDARY AND OFF SYSTEM														\$	-
SPECIAL PROJECTS														\$	-
ECONOMIC DEVELOPMENT													-	\$	-
ENHANCEMENT PROJECTS														\$	-
TOTAL PROGRAMMED	\$	6.604	\$	-	\$ 0.135	\$	-	\$	-	\$	1.856	\$	0.015	\$	8.610
ESTIMATED FUNDS	\$	6.604	\$	-	\$ 0.135	\$	-	\$	-	\$	1.856	\$	0.015	\$	8.610
				-			-		-						

Figure 3

FROM THE SOUTH DAKOTA DEPARTMENT OF TRANSPORTATION TENTATIVE 2006-2010 STIP COMPARING RAPID CITY'S MPO PROJECTS TO ESTIMATED FUNDS

CATEGORY	INTERSTATE	NHS	STP	BF	RIDGE	RSI		ST	ATE	L(DCAL	Т	OTAL
INTERSTATE												\$	-
MAJOR ARTERIAL CONST/RECONST		\$ 10.555	\$ 9.333				9	\$	4.385			\$	24.273
MAJOR ARTERIAL RESURFACING												\$	-
MINOR ARTERIAL CONST/RECONST												\$	-
MINOR ARTERIAL RESURFACING												\$	-
STATE SECONDARY CONST/RECONST												\$	-
STATE SECONDARY RESURFACING												\$	-
BRIDGE REPLACEMENT												\$	-
STATE TRUNK 3-R STRUCTURES				\$	0.131		9	5	0.033			\$	0.164
EASTERN DAKOTA EXPRESSWAY												\$	-
GRAVEL STOCKPILES												\$	-
RAILROAD CROSSING												\$	-
URBAN SYSTEMS			\$ 1.639				9	\$	0.161			\$	1.800
ROADWAY SAFETY IMPROVEMENT												\$	-
ACCIDENT PREVENTION												\$	-
CONTRACT SURFACE TREATMENT												\$	-
RECREATIONAL TRAILS PROGRAM												\$	-
GAME, FISH AND PARKS												\$	-
SCENIC BYWAYS												\$	-
COUNTY SECONDARY AND OFF SYSTEM			\$ 1.557	\$	0.132		97	5	0.343	\$	0.033	\$	2.065
SPECIAL PROJECTS												\$	-
ECONOMIC DEVELOPMENT												\$	-
ENHANCEMENT PROJECTS												\$	-
TOTAL PROGRAMMED	\$ -	\$ 10.555	\$ 12.529	\$	0.263	\$ -	. 9	\$	4.922	\$	0.033	\$	28.302
ESTIMATED FUNDS	\$ -	\$ 10.555	\$ 12.529	\$	0.263	\$ -	. 9	\$	4.922	\$	0.033	\$	28.302

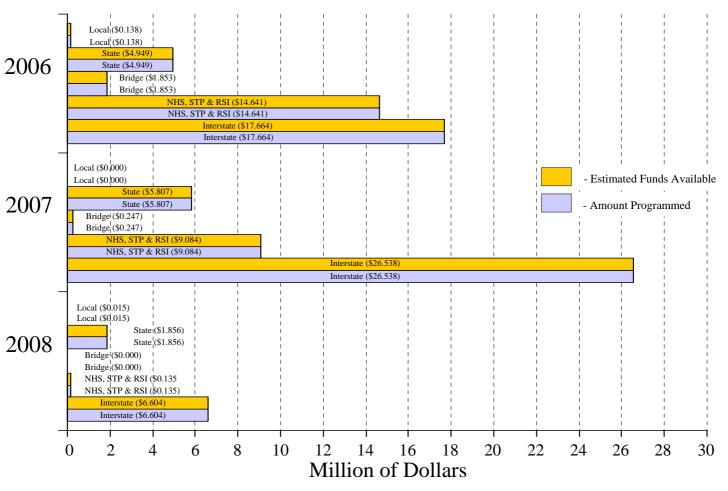
Figure 3
FROM THE SOUTH DAKOTA DEPARTMENT OF TRANSPORTATION TENTATIVE 2006-2010 STIP

COMPARING RAPID CITY'S MPO PROJECTS TO ESTIMATED FUNDS

CATEGORY	INTERSTATE	NHS	STP	BRIDGE	RSI	STATE	LOCAL	T	OTAL
INTERSTATE						\$ 1.013		\$	1.013
MAJOR ARTERIAL CONST/RECONST						\$ 4.502		\$	4.502
MAJOR ARTERIAL RESURFACING								\$	-
MINOR ARTERIAL CONST/RECONST								\$	-
MINOR ARTERIAL RESURFACING								\$	-
STATE SECONDARY CONST/RECONST								\$	-
STATE SECONDARY RESURFACING								\$	-
BRIDGE REPLACEMENT				\$ 0.270		\$ 0.068		\$	0.338
STATE TRUNK 3-R STRUCTURES								\$	-
EASTERN DAKOTA EXPRESSWAY								\$	-
GRAVEL STOCKPILES								\$	-
RAILROAD CROSSING								\$	-
URBAN SYSTEMS						\$ 2.800		\$	2.800
ROADWAY SAFETY IMPROVEMENT								\$	-
ACCIDENT PREVENTION								\$	-
CONTRACT SURFACE TREATMENT								\$	-
RECREATIONAL TRAILS PROGRAM								\$	-
GAME, FISH AND PARKS								\$	-
SCENIC BYWAYS								\$	-
COUNTY SECONDARY AND OFF SYSTEM								\$	-
SPECIAL PROJECTS								\$	-
ECONOMIC DEVELOPMENT								\$	-
ENHANCEMENT PROJECTS								\$	-
TOTAL PROGRAMMED	\$ -	\$ -	\$ -	\$ 0.270	\$ -	\$ 8.383	\$ -	\$	8.653
ESTIMATED FUNDS	\$ -	\$ -	\$ -	\$ 0.270	\$ -	\$ 8.383	\$ -	\$	8.653

Figure 4

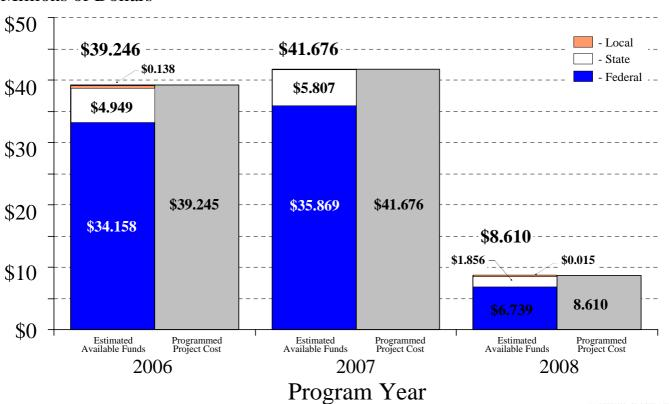
Comparison of Estimated Funding Vs. Available Funding Rapid City MPO Projects taken from SDDOT's Tentative 2006-2010 STIP



Programmed Projects and Estimated Available Funds

Rapid City MPO Projects taken from SDDOT's Tentative 2005-2009 STIP

Millions of Dollars



III. FUGITIVE DUST CONTROL

The Clean Air Act Amendments (CAAA) of 1990 were signed into law November 15, 1990. These amendments established guidelines calling for substantial compliance and adoption of Reasonably Available Control Technology (RACT) which are designed to improve air quality, including air quality related to transportation. Rapid City Municipal Code chapters 8.34-8.44 and Pennington County Air Quality Ordinance #12, Revised, are recognized as the local air quality improvement guidelines. Additionally, ARSD 74:36:18 regulate state facilities within the Rapid City area.

The Air Quality Control Zone is defined in Ordinance #12 Revised as: "The geographical portion of Pennington County, South Dakota, that encompasses the northwest corner of Section 15, Township 2N, Range 6E to the northeast corner of Section 14, Township 2N, Range 8E, to the southeast corner of Section 35, Township 1N, Range 8E to the southwest corner of Section 34, Township 1N, Range 6E, to the northwest corner of Section 15, Township 2N, Range 6E and those portions of Sections 10, 11 and 12 of Township 2N, Range 6E, Sections 7, 8, 9, 10, 11 and 12 of Township 2N, Range 7E, Sections 7, 8, 9, 10 and 11 of Township 2N, Range 8E lying within Pennington County and subject to the jurisdiction of the Board of Commissioners of Pennington County, South Dakota, excluding that portion located within the city limits of Rapid City. Rapid City Municipal Code chapters 8.34-8.44 address air quality issues within the city limits of Rapid City. ARSD 74:36:18 addresses air quality issues at state facilities within the Air Quality Control Zone.

This TIP has been developed to address air quality issues and projects. The Rapid City Metropolitan Transportation Planning Process incorporates several local government agencies and each has instituted methods or procedures designed to reduce transportation generated fugitive dust.

The purpose of the RACT is to focus on preventive measures rather than mitigation measures; in other words, preventing the problem instead of having to fix the problem later. The following Control Measures, as recommended by the United States Environmental Protection Agency (EPA), are included in the local air quality ordinances:

- 1. Pave, vegetate, or chemically stabilize access points where unpaved traffic surfaces adjoin paved roads.
- 2. Require dust control plans for construction or land clearing projects.
- 3. Require haul trucks to be covered.
- 4. Provide for traffic rerouting or rapid clean up of temporary (and not readily preventable) sources of dust on paved roads (water erosion runoff, mud/dirt carryout areas, material spills, and skid control sand). Delineate who is responsible for cleanup.
- 5. Require improved material specification for and reduction of usage of skid control sand or salt (e.g., require use of coarse, nonfriable material during snow and ice season).
- 6. Require dust control measures for material storage piles.
- 7. Provide for storm water drainage to prevent water erosion onto paved roads.
- 8. Require revegetation, chemical stabilization, or other abatement of wind erodible soil, including lands subjected to mining, abandoned farms, abandoned construction sites and vacant lots.

In March of 2001, the City of Rapid City submitted an updated Fugitive Dust Control Plan to the Rapid City Area Air Quality Board. The Board approved the plan and will be updated in the Spring of 2004. This plan identifies sources of fugitive dust under City control and presented recommendations for controlling particulate emissions.

The City has been very aggressive in its approach towards improving air quality. This approach has been implemented through stringent paving requirements, the refinement of Public Works operations, monitoring the Street Department's day to day operation, purchasing the latest control technology equipment, and amending the City Ordinance relating to the paving of private parking and circulation.

Since the original adoption of the Fugitive Dust Control Plan in 1980, only 32 miles of unpaved streets remain. Most of the paving funds have come from contributions from developers and individuals participating in the "Out of the Dust" program. These projects are designed to improve unpaved roads or alleys. "Out of the Dust" projects are funded with a forty-percent contribution from the City 1/2 Cent Sales Tax Fund dedicated to roadway improvements, and a sixty- percent contribution from adjacent landowners. These projects are typically initiated by a request or petition from a landowner. Thus, programming future projects may be difficult since project requests, surveying, cost estimates and actual construction may all be done in one year.

In early 1992 an alley inventory was completed so that a prioritization could be established concerning the paving of alleys. At that time, approximately eighty percent of the 32.5 miles of alleys in the City were not paved. Since the 1992 alley inventory, an additional 8.55 miles of alleys have been paved, reducing the number of unpaved alleys to approximately fifty percent. Due to the limited funding available, most of the emphasis on alley paving has been in high traffic commercial and industrial areas. Future alley paving projects will be programmed as funding becomes available.

During the spring seasons of 1993 and 1994, Rapid City Transportation Planning Staff completed a survey of unpaved parking lots in the downtown core area. This information was used to determine the overall acreage of unpaved parking areas, acreage of unpaved parking, landowners, present use, and the combined contribution the lots make in creating fugitive dust. The Rapid City Council will also have this information at their disposal to use as a guide for revising the existing paving requirements and for finding means to pave existing unpaved parking areas that are exempt from paving requirements.

Concerning new streets, the City of Rapid City Subdivision Ordinance requires that newly platted private streets be designed and built to City standards. These standards require a minimum paving design of five inches of asphalt on a base, which increases relative to the projected traffic on the street. The City standards mandate that all contractors disturbing more than one acre of natural or existing surface area apply to the Rapid City Air Quality Division for a construction permit. Facility design is approved at the preliminary plat stage. Prior to final plat approval, the improvements must be implemented per City specifications or a performance bond must be posted.

The City Street Department operations have made several changes to positively affect the air quality. Snow removal procedures, and traction and deicing material application procedures follow the same general guidelines. These guidelines have been established to increase worker awareness to resourcefulness, air quality, and practical operating procedures.

In 1993, new specifications were written for deicing material, reducing the amount of calcite content by 50% to a maximum content of 25%. The City continues to use river sand (which meets the maximum calcite content of 25%) combined with approximately 20% salt and 90 gallons of magnesium chloride per nine cubic yard load for most deicing operations. The City originally began using the liquid deicer magnesium chloride (also called Magnesium Water or identified by its chemical name as MgCl2) in the downtown core area. This product performs very well on ice to one-quarter inch thick. On ice buildup or packed snow, a combination of magnesium chloride and salt will successfully melt through the buildup.

Experimentation with magnesium chloride has led to the following successful application methods:

- 1) Straight -- The solution is sprayed or distributed from a truck mounted tank.
- 2) Salt/Magnesium Chloride Combination -- Depending on the size of the truck, 45 to 90 gallons of Magnesium Water is added to the top of a load of straight salt.
- 3) Sand/Salt/Magnesium Chloride Combination -- Depending on the size of the truck, 45 to 90 gallons of Magnesium Water is added to the top of a load of a sand/salt mixture.

Further experimentation with magnesium chloride during various snowfall and icing events will help determine the most effective use of this material. When the most effective means of use is determined and additional application equipment is purchased, the application of this product will be extended to other key streets.

In the downtown core area and on principal arterials sand use has been discontinued; however, during periods of heavier snow pack some sand may be required as determined by the Director of Public Works. The amount of sand used per event has been significantly reduced on all City streets. Sand is reapplied less frequently, and any new application is based upon traffic safety conditions in specific areas. Sweeping is conducted between sandy events when the temperatures are high enough to stay freezing.

The downtown streets and arterial streets are swept every other week and the downtown streets are water flushed once per month. However, Omaha Street, West Chicago Street and Deadwood Avenue are swept every week and Omaha Street is water flushed once per month due to the heavy truck traffic on these streets. The collectors and local streets are swept approximately every four to six weeks. Regenerative air vacuum sweepers and/or flushing trucks are used on arterial routes and major collector streets every three to four weeks, however, Omaha Street is flushed once per month. A mix of mechanical, vacuum, and regenerative air vacuum sweepers continue to work the residential streets with a circuit of the City being completed every six to eight weeks, depending on the amount of material on the streets and weather conditions.

Fugitive dust sources at the landfill are being controlled through the use of dust suppressants on temporary haul roads, at the working face and on gravel access roads. Gravel access roads are being paved as time and money permit. Trackout is limited through fifty foot sections of three inch gravel pads to knock muddy materials off wheels between the working face and the main access roads. Wind erosion is minimized through temporary surface application of yard waste grindings and compost on disturbed areas. This year include development of a reclamation plan for the site. Other fugitive dust emitting activities such as grinding and compost turning is curtailed during periods of high wind.

Utility maintenance has established a temporary drying bed for soil from water line breaks to minimize trackout from their shop area. Future plans include an engineered drying bed. Decanting water from trucks into water utility trenches and the use of filter fabric near tailgates limits muddy spillage onto roads which dries and produces fugitive dust. Dump truck loads of drysoil are covered with tarps to control fugitive dust during transportation.

The City of Rapid City understands the importance of air quality and has attempted to promote City ordinances and standards which further improve the air quality. Policies, which previously allowed development without the paving of all circulation and parking areas, have been replaced with tougher policies to ensure that all of the City's controls are directed towards improving rather than deteriorating the existing air quality.

This TIP provides a means of monitoring and implementing projects, which will assist in alleviating air quality concerns. Dedicated paving improvements funds are continually programmed as long as there is an existing need.

IV. RECOMMENDED PROJECTS AND PROGRAMS

A listing of projects, programs, and funding sources during Fiscal Years 2006 – 2010 follows. The projects are listed in order of priority as designated by private citizens, the Citizen's Advisory Committee, the Technical Coordinating Committee, the Executive Policy Committee, Planning Staff, and the South Dakota Department of Transportation (SDDOT). The recommended projects and programs have been grouped into "System or Functional Element" categories.

The Rapid City Area Transportation Planning Organization and Rapid City Area Air Quality Board affirm that the projects identified in the Transportation Improvement Program will not cause or contribute to violations, increase the severity and frequency of existing violations, or delay any progress towards improving the air quality.

V. LIST OF PROJECTS

<u>Pi</u>	age
RAPID CITY REGIONAL AIRPORT FIVE-YEAR CIP PROGRAM	17
PUBLIC TRANSPORTATION PROJECTS	
Rapid City Public Transportation Public Transportation - Private Non-Profit Org	
STREET AND HIGHWAY PROJECTS	
Interstate 3-R Roadway Program	21
Major Arterial Construction/Reconstruction Projects	
Major Arterial Resurfacing Projects	
Minor Arterial Construction/Reconstruction Projects	
Minor Arterial Resurfacing Projects	
Bridge Replacement Projects	
State Trunk 3-R Structure Projects	26

HIGHWAY SAFETY/TRAFFIC ENGINEERING, RAILROAD CROSSING PROTECTION

27
27
28
29
29
30
30
31
31
32
0.0
33
33
34
35
39

RAP 2005-2014 ACIP

Airport Name: Rapid City Regional Airport NPIAS No.: 46-0048 Master Plan Date: 01/01/00 Associated City: Rapid City, SD Site No.: 22776.A ALP Date: 07/01/00

County Name: Pennington Location Ident: RAP

	County Code:			SMSA No.:				
		Scheduled			Airports	- Airports		
	Service	-Service -	Air Taxi 🚣	Mail	Annual		Proposed	Proposed
4.000	Based Annual	Annual	r	Service	ltinerant -	Total	New	New Runway
	Aircraft Enplanemements	Operations	Enplanements	YY or N)	Operations	Operations		Extensions -
Current	100 - 225.731	14,864	500	\mathbf{Y}	41,637	56,164	N/A	NIA
1-5 Years	101 227,025	11,896	600	Y :	44,238	68,200	· NIA 🚘	NA
6-10 Years	106 262,845	=13,110	700	Υ	46,964	71,933	- N/A	NA
Item No.	Item Description	Year	Total Cost	FAA Share	Sponsor/State Share	FAA NPIAS Code	FAA Priority Code	Remarks State Share: 2%
<u> </u>	Taxiway A Realignment, Phase 2 & 4 Paving Projects	2005	\$8,600,000	\$8,170,000	\$430,000	SARWSF	94	Move Taxiway out of RSA
2	Master Plan Update	2005	\$200,000	\$190,000			66	
	Total		\$8,800,000	\$8,360,000		····		
Contract Contract				~ (0.05 TO 100 E 125 A	57764688887888	Contract Contract		
1	Security System Upgrade	2006	\$130,000	\$123,500			83	
2	General Aviation Security Lighting Project	2006	\$522,000	\$495,900			41	
3	Covered Walkway to Terminal Parking	2006	\$500,000	\$475,000			23	
	Total		\$1,152,000	\$1,094,400		Kindlem Scales Made, Wol. S. Bere, A.S.		
1	Rehabiitate/Strengthen North G/A Apron	2007	\$930,000	\$883,500	\$46,500	STAPIM	41	26.
2	Old Terminal Demolition and Ramp Exp	2007	\$1,750,000	\$1,662,500			41	
3	Construct Deicing Facility	2007	\$1,200,000	\$1,140,000			59	
·	Total		\$3,880,000	\$3,686,000	<u> </u>	1		
	tour	and the party					277	
1	SRE - Plow/Truck Spreader	2008	\$300,000	\$285,000	·		47	Replacement of 1996
2	SRE - Plow/Truck Spreader	2008	\$300,000	\$285,000	<u> </u>		47	Replacement of 1996
3	Sanitary Sewer Connection to City	2008	\$850,000	\$807,500			44	On-Airport Property
4	Perimeter Security Improvements	2008	\$450,000			SAEQSE	59	
	Total		\$1,900,000	\$1,805,000			4.50	
4		2009	\$1,500,000	\$1,425,000		OTGTAC	22	Clinkle call on Amand Brooms
2	Construct I90 Access Road	2009	\$1,500,000				22	Eligible only on Airport Property
3	Acquire De-icer truck Snow Removal Chemical Sorage Facility	2009	\$750,000			1	39	Eligible only on Airport Property
3		2000	\$2,340,000	\$2,223,000				
	Total		\$2,340,000	\$2,223,000	 			
1	SRE - Plow/Truck Spreader	2010	\$300,000	\$285,000		STEQSN	47	Replacement of 1996
2	SRE - Plow/Truck Spreader	2010	\$300,000	\$285,000			47	Replacement of 1996
3	Replace CFR 18	2010	\$900,000	\$855,000				
4	Security Improvements (Perimeter)	2010	\$450,000	\$427,500	\$22,500	0	0	

Print Date: <u>5/10/2005</u> Revision Date: <u>4/29/05</u>

	Airport Name: Rapid City Regional Airport Associated City: Rapid City, SD County Name: Pennington County Code:	ort		NPIAS No.: 46-0048 Site No.: 22776.A Location Ident: RAP SMSA No.:			Master Pla ALP Date:		01/01/00 07/01/00
	Scheduled Service**	Scheduled Service	. Air Taxi	Mail	Airports Annual	Airports Annual	Proposed	Proposed :	
	Based Annual Aircraft Enplanemements	Annual Operations	Annual Enplanements	Service (Yor N)	Itinerant :: Operations	Total Operations	New Rimways	New Runway Extensions	
Current 1-5 Years	100 .225.731	14:864 11:896	500 600	Y Share	41,637 ** 44,238	56,164 68,200	N/A N/A	N/A N/A	
6-10 Years	106 262,845	13,110	700	* • Y	46,964	71,933	NÄ	N/A	
Item No.	Item Description	Year	Total Cost	FAA Share	Sponsor/State Share	FAA NPIAS Code	FAA Priority Code	Remarks State Share: 2	%
	Total		\$1,950,000		\$97,500				
1	Rwy 14/32 Pavement Rehabilitation	2011	\$1,000,000	\$950,000	\$50,000	STEQSN	47		
2	Security Improvments (Surveillance Equip)	2011	\$900,000	\$855,000	\$45,000	·	47		
The desired the object of the object of	Total		\$1,900,000	\$1,805,000	\$95,000				
1	Rehab Airport Public Roads	2012	\$2,000,000						
	Total		\$2,000,000	\$1,900,000	\$100,000		** 25%		
1	Terminal Expansion, add 3 gates	2013	\$7,000,000	\$6,650,000	chanded the bear of the second	STEQSN	47	Replacement of 1	
	Total		\$7,000,000	\$6,650,000	\$350,000			100000000000000000000000000000000000000	
1	Rwy 5/23 & Twy B Rehabilitation	2014	\$2,000,000	\$1,900,000	\$100,000		Park of Associate		
	Total		\$2,000,000		\$100,000				
	Grand Totals		\$32,922,000	\$31,275,900	\$1,646,100				

Print Date: <u>5/10/2005</u> Revision Date: <u>4/29/05</u>

Submitted: 5/6/05

	TIP		
Project Number	Project Description	Estimated Costs	Funding Sources
	CALENDAR YEAR 2006		
Ropts. 06-1	Annual Operating Assistance for Fixed Route	\$577,220.00	Federal (Sec 5307)
•	and Dial-A-Ride service	\$487,575 00	Local
	\$300,254 FTA assistance for ADA service	\$28,425.00	State
	\$277,066 FTA assistance for Fixed Rt. service	\$1,093,220.00	TOTAL
	,		
Rcpts. 06-2	Capital assistance for purchase of two 25ft. ADA	\$373,500.00	Federal (Sec 5307)
	approved fixed route transit vehicles	\$76,500.00	Local
		\$450,000.00	TOTAL
Rcpts. 06-3	Capital assistance for purchase of two 25ft. ADA	\$103,750.00	Federal (Sec 5307)
•	approved Dial-A-Ride paratransit vehicle	\$21,250.00	Local
	(Replace 1999 vehicles)	\$125,000.00	TOTAL
	\$103,750 FTA assistance for ADA service		

Rcpts. 06-4	Construct Storage/Maintenance facility	\$1,600,000.00	Federal (Sec 5307)
Topico V	(Note-Would seek discretionary funds for project)	\$400,000.00	Local
	Not fiscally constrained with Formula funds	\$2,000,000.00	
	140(Hadaily Collationica Will Formula Turisa	4 2,0 4 2,010.00	, **
	CALENDAR YEAR 2007		
D 07.4	Annual Operating Assistance for Fixed Route	\$600 309 00	Federal (Sec 5307)
Rcpts. 07-1		\$508,215.00	•
	and Dial-A-Ride service		
	\$312,161 FTA assistance for ADA service	\$28,425.00	
	\$288,148 FTA assistance for Fixed Rt. service	\$1,136,949.00	TOTAL
D	Outliet and internal for much one of two 25ft ADA	\$373 500 00	Federal (Sec 5307)
Rcpts. 07-2	Capital assistance for purchase of two 25ft. ADA		
	approved fixed route transit vehicles	\$76,500.00 \$450.000.00	
		\$450,000.00	TOTAL
5 / 67.0	O	\$107 000 00	Federal (Sec 5307)
Rcpts. 07-3	Capital assistance for purchase of two 25ft. ADA		· ·
	approved Dial-A-Ride paratransit vehicle	\$22,100.00	
	(Replace 2000 vehicles)	\$130,000.00	TOTAL
	\$107,900 FTA assistance for ADA service		
	OALENDAD VEAD 2000		
	CALENDAR YEAR 2008	#604 224 DD	Foderal (Con E207)
Rcpts. 08-1	Annual Operating Assistance for Fixed Route	· ·	Federal (Sec 5307)
	and Dial-A-Ride service	\$529,681.00	
	\$324,647 FTA assistance for ADA service	\$28,425.00	
	\$299,674 FTA assistance for Fixed Rt. service	\$1,182,427.00	TOTAL.
		4004 705 00	F-d-rel (Con 5007)
Rcpts. 08-2	Capital assistance for purchase of two 25ft. ADA		Federal (Sec 5307)
	approved fixed route transit vehicles	<u>\$78,795.00</u>	
		\$463,500.00	TOTAL
		#440 050 00	Castanal (Cas E207)
Rcpts. 08-3	Capital assistance for purchase of two 25ft. ADA		Federal (Sec 5307)
	approved Dial-A-Ride paratransit vehicle	\$22,950.00	
	(Replace 2001 vehicles)	\$135,000.00	TOTAL
	\$112,050 FTA assistance for ADA service		
	CALENDAR YEAR 2009	****	F-d1 /0 F007
Rcpts. 09-1	Annual Operating Assistance for Fixed Route		Federal (Sec 5307)
	and Dial-A-Ride service	\$552,005.00	
	\$337,633 FTA assistance for ADA service	\$28,425.00	
	\$311,661 FTA assistance for Fixed Rt. service	\$1,229,724.00	IOTAL
			m 1 . 1 / M
Rcpts. 09-2	Capital assistance for purchase of two 25ft. ADA		Federal (Sec 5307)
	approved paratransit vehicles	<u>\$23,120.00</u>	
	(Replace 2002 vehicles)	\$136,000.00	TOTAL

TIP

PUBLIC TRANSPORTATION (PRIVATE NONPROFIT)

The Rapid City Area Metropolitan Planning Organization anticipates the following requests for vehicles from the local private nonprofit groups for Section 5310 (formerly Section 16) funding. Applications will be ranked at the local level and recommendations will be forwarded to the Office of Air, Rail and Transit, South Dakota Department of Transportation, for consideration against the applications received Statewide. This list does not imply that any of the following vehicle requests will be funded within the Rapid City Area Metropolitan Planning Organization

VEHICLE TYPES	FY2006	FY 2007	FY2008
30 Passenger Bus w/ lift	1	1	1
9/2 Mini-busses w/lift (11 passenger) 8 Passenger Vans	4	4	4
19 Passenger Mini-busses			
6 Passenger Station Wagon15 Passenger Vans			
Wheel chair lift assembly	3	4	4
Total vehicles requested	5	5	5
Total funds requested	\$171,000	\$171,000	\$171,000

PROJECT NUMBER	PCEMS	COUNTY	LENGTH (mi.)	ROUTE NO.	LOCATION OF PROJECT		TYPE OF IMPROVEMENT (FEDERAL FUNDS)	TOTAL COST (MILLIONS)
INTERSTATE 3	8-R PR	OGRAM						
	, 11 1 11	O OZLIZIVI			* FISCAL YEAR 2006 *			
IM-PH 90-1(61)49 P-PH 0079(49)85	5586 6951	Meade	2.6	I90 SD79	I-90, Exit 51 at Black Hawk & SD79 North and south bound lanes from Black Hawk Creek Structure to I-90		I-90, Reconstruct Interchange, Strs & Mainline east and west bound lanes, SD79 portion, reconstruct	11.933 (Fed) <u>1.185</u> (State) 13.118 TOTAL
		Also funde	ed in:					
			Minor Arte Roadway S		ruction/Reconstruction Projects provement	2.009 3.256		oject Cost 18.383
IM 90-1(110)46	6556	Meade	5.0	190	Fm near SE Black Hawk, Exit (SD7 NW	9)	Grading & AC surfacing of service road	4.921 (Fed) <u>0.489</u> (State) 5.410 TOTAL
BRF 0079(43)79 IM 190-2(02)0 P 0016(42)68	6916 6915 000E	Pennington	4.9	I190 SD79 US16	I-190 from the junction of US16B / SD44 N, SD79 - W Chicago Street from Mt. View Rd to Sturgis Road, US16 - joint repair from near Kansa City St to Omaha & SD79 - 01. & 0. of SD445 over Rapid Creek & DM&	.3 W	Pavement restoration, shoulder repair, joint repair, deck overlay, rail, joints and approach	0.523 (Fed) <u>0.052</u> (State) 0.575 TOTAL
		Also funde	ed in:		γ		Total Pr	oject Cost
				rial Resur	facing Projects facing Projects t Projects	0.066 0.767 0.800	,	2.208
IM-P 90-2(134)59	4259	Pennington	0.0	190	I90 from LaCrosse Street East to 1/2 distance between Elk Vale & E. North Street Exits		Landscaping, concrete sidewalk & irrigation	0.287 (Fed) 0.029 (State) 0.316 TOTAL
					* FISCAL YEAR 2007 *			
IM-NH 90-2(39)61	1939	Pennington	2.0	190 SD437	Exit 61, Elk Vale Road, from N of the railroad tracks to N of Mall Drive		Urban interchange, Str.s - Dk overlays, Dk grinding, Epoxy dk seal & appr. slabs	14.117 (Fed) <u>1.402</u> (State) 15.519 TOTAL

PROJECT NUMBER	PCEMS	COUNTY	LENGTH (mi.)	ROUTE NO.	LOCATION OF PROJECT	TYPE OF IMPROVEMENT (FEDERAL FUNDS)	TOTAL COST (MILLIONS)							
INTERSTATE 3	INTERSTATE 3-R PROGRAM (con't)													
					* FISCAL YEAR 2007 * (con't)									
IM 90-1(120)31	6180	Meade	12.1	190W	West bound lane from Sturgis Exit (#32) to just west of the W Piedmon Exit (#44)	Reconstruct main line, deck overlay approaches	12.421 (Fed) 1.233 (State) 13.654 TOTAL							
					* FISCAL YEAR 2008 *									
IM 90-I(38)38	5580	Meade	5.5	190	East bound lane from 1 mile east of Exit 37 (approx 2 miles north of Tilford) to just west of the W Piedmo (#44) Exit	Reconstruct main line, deck overlay approaches	6.604 (Fed) 0.656 (State) 7.260 TOTAL							
					* FISCAL YEAR 2010 *									
IM 90-2()58		Pennington		190	Over Maple Ave, 0.5 East of Haines Interchange; Over Box Elder Creek, 1.6 & 2.1 East of St. Pat Interchange Over RR, EAFB Entrance & Old EAI Main Ent, 1.6, 1.5 & 1.0 W of Exit 67	B	0.000 (Fed) <u>1.013</u> (State) 1.013 TOTAL							
MAJOR ARTEI	RIAL C	CONSTRU	JCTION	/RECO	NSTRUCTION									
					* FISCAL YEAR 2006 *									
P-PH 0044(31)43	5617	Pennington	0.4	SD44	Mt. View Rd. from N of Jackson Blvd. intersection to S of Chicago St., intersections of Mt. View/W. Main & Mt. View/Omaha	Urban reconstruction (from N of Jac Blvd. intersection to S of Chicago St intersection), upgrade signal heads, controller & loops (intersection of Mt View/W Main) & signal upgrade (Mt. View/Omaha)	. <u>0.897</u> (State) 4.968 TOTAL							
		Also funde	d in: Roadway \$	Safety Imp	provement	0.770	tal Project Cost 5.738							

PROJECT NUMBER	PCEMS	COUNTY	LENGTH (mi.)	ROUTE NO.	LOCATION OF PROJECT	TYPE OF IMPROVEMENT (FEDERAL FUNDS)	TOTAL COST (MILLIONS)					
MAJOR ARTERIAL CONSTRUCTION/RECONSTRUCTION (con't)												
					* FISCAL YEAR 2007 *							
P 0044(52)50	6437	Pennington	3.9	SD44	From the end of the concrete in Rapid City to the junction with Airport Road	Grading & surfacing	3.116 (Fed) <u>0.686</u> (State) 3.802 TOTAL					
		Also funde		rial Consti	ruction/Reconstruction Projects	Total P	roject Cost 7.804					
					* FISCAL YEAR 2009 *	1.002	7.001					
NH 2016()64	6875	Pennington	3.5	US16B	From US16 to SD79 in Rapid City	Grading & PCC paving	10.555 (Fed) 2.330 (State) 12.885 TOTAL					
P 0044()40	6925	Pennington	2.6	SD44	Jackson Blvd, from Chapel Lane Road to Mountain View Road in Rapid City	Grading, storm sewer, curb & gutter & PCC paving	9.333 (Fed) 2.055 (State) 11.388 TOTAL					
					* FISCAL YEAR 2010 *							
SA 0718		Pennington	1.7		East Blvd. from St. Joseph St. to North St. & North St. from East Blvd to Cambell St.	Urban grading & PCC paving .	0.000 (Fed) <u>4.502</u> (State) 4.502 TOTAL					
MAJOR ARTE	MAJOR ARTERIAL RESURFACING											
					* FISCAL YEAR 2006 *							
NH-P 0238(04)43	5445	Pennington	1.2	SD238	From SD79 to SD44	Pavement restoration & AC resurf	0.996 (Fed) <u>0.219</u> (State) 1.215 TOTAL					

PROJECT NUMBER	PCEMS	COUNTY	LENGTH (mi.)	ROUTE NO.	LOCATION OF PROJECT		TYPE OF IMPROVEMENT (FEDERAL FUNDS)		TOTAL COST (MILLIONS)
MATOD ADTEI	DIAT D	ECTIDEA	CINC (14)					
MAJOR ARTEI	KIAL K	KESUKFA	CING (con t)	* FISCAL YEAR 2006 * (con't)				
					FISCAL TEAR 2006 (COII I)				
BRF 0079(43)79 IM 190-2(02)0 P 0016(42)68	6916 6915 000E	Pennington	4.9	I190 SD79 US16	I-190 from the junction of US16B / SD44 N, SD79 West Chicago Stree from Mt. View Rd to Sturgis Road, US16 joint repair from near Kansas City Street to Omaha & SD79 - 01. 6 0.3 W of SD445 over Rapid Creek & DM&E RR	&	Pavement restoration, shoulder r joint repair, deck overlay, rail, joir approach	•	0.054 (Fed) <u>0.012</u> (State) 0.066 TOTAL
		Also funde						Total Proje	
					am Projects	0.575			2.208
			Minor Arte Bridge Re		acing Projects	0.767 0.800			
			Driage Ite	Diacerrieri	1 10,000	0.000			
MINOR ARTER		ONCTDI	ICTION	/DECO	NCTDICTION				
WIINOK AKIEN	MAL C	UNSTRU	CHON	KECU.	* FISCAL YEAR 2006 *				
					FISCAL TEAR 2000				
IM-PH 90-1(61)49 P-PH 0079(49)85	5586 6951	Meade	2.6	190 SD79	I-90, Exit 51 at Black Hawk & SD79 North and south bound lanes from Black Hawk Creek Structure to I-90	,	I-90, Reconstruct interchange, St Mainline east and west bound lar SD 79 portion, reconstruct		1.646 (Fed) 0.363 (State) 2.009 TOTAL
		Also funde	d in:						
			Interstate	•		13.118		Total Proje	
			Roadway	Safety Imp	provement	3.256			18.383
					* FISCAL YEAR 2007 *				
P 0044(52)50	6437	Pennington	3.9	SD44	From the end of the concrete in Rapid City to the junction with Airport Road		Grading & surfacing		3.280 (Fed) 0.722 (State) 4.002 TOTAL
		Also funde	d in:					Total Proje	ct Cost
			Major Arte	rial Consti	ruction/Reconstruction Projects	3.802		,	7.804

PROJECT NUMBER	PCEMS	COUNTY	LENGTH (mi.)	ROUTE NO.	LOCATION OF PROJECT		TYPE OF IMPROVEMENT (FEDERAL FUNDS)	TOTAL COST (MILLIONS)
MINOR ARTER	RIAL R	ESURFA	CING					
					* FISCAL YEAR 2006 *			
BRF 0079(43)79 IM 190-2(02)0 P 0016(42)68	6916 6915 000E	Pennington	4.9	I190 SD79 US16	I-190 from the junction of US16B / SD44 N, SD79 West Chicago Street from Mt. View Rd to Sturgis Road, US16 joint repair from near Kansas City Street to Omaha & SD79 - 01. & 0.3 W of SD445 over Rapid Creek & DM&E RR	t	Pavement restoration, shoulder repair, joint repair, deck overlay, rail, joints and approach	0.629 (Fed) 0.138 (State) 0.767 TOTAL
		Also funde		0 D D	Duringto	0.575	Total Pro	ject Cost
			Major Arte		am Projects acing Projects Projects	0.575 0.066 0.800		2.208
P 0044(63)54	003G	Pennington	11.2	SD44	From Rapid City Airport Road to Farmingdale		Cold in place recycle & ac resurfacing	2.223 (Fed) <u>0.490</u> (State) 2.713 TOTAL
STATE SECON	DARY	CONSTI	RUCTIO	N/REC	ONSTRUCTION			
P3230(03)44	3711	Pennington	1.0	SD230	* FISCAL YEAR 2006 * From Lowry Lane to the Rapid City East Urban Limits		Grading & surfacing	0.738 (Fed) <u>0.162</u> (State) 0.900 TOTAL
BRIDGE REPLA	ACEM	ENT PRO	DJECTS	;				
					* FISCAL YEAR 2006 *			
BRF 90-2(92)64	4438	Pennington	0.0	190	2.3 miles E of Elk Vale Road Exit		Structure and approach grading	1.195 (Fed) <u>0.299</u> (State) 1.494 TOTAL

PROJECT NUMBER	PCEMS	COUNTY	LENGTH (mi.)	ROUTE NO.	LOCATION OF PROJECT		TYPE OF IMPROVEMENT (FEDERAL FUNDS)	TOTAL COST (MILLIONS)						
BRIDGE REPLA	BRIDGE REPLACEMENT PROJECTS (con't) * FISCAL YEAR 2006 * (con't)													
BRF 0079(43)79 IM I90-2(02)0 P 0016(42)68	6916 6915 000E	Pennington	4.9	I190 SD79 US16	I-190 from the junction of US16B / SD44 N, SD79 West Chicago Street from Mt. View Rd to Sturgis Road, US16 joint repair from near Kansas City Street to Omaha & SD79 - 01. & 0.3 W of SD445 over Rapid Creek & DM&E RR	, ×	Pavement restoration, shoulder repair, joint repair, deck overlay, rail, joints and approach	0.640 (Fed) <u>0.160</u> (State) 0.800 TOTAL						
		Also funde		3-R Progra	am Projects	0.575	Total Proj	ect Cost 2.208						
			Major Arte	rial Resurf	acing Projects acing Projects	0.066	6							
					* FISCAL YEAR 2007 *									
BRF 0044(69)39 BRF 0079(57)60	003U 003V	Custer Pennington	0.0	SD44 SD79	SD79 - 1.6 S of the Pennington Co. line over Battle Creek & 6.6 N of the Custer Co. Line over Spring Creek & SD 44 - 4.1 SW of SD79 over Rapid Creek		Epoxy deck seal	0.247 (Fed) <u>0.062</u> (State) 0.309 TOTAL						
					* FISCAL YEAR 2010 *									
BRF 0235()48		Pennington	0.0 \$	SD235	SE Connector - Over SD44/Railroad & over Rapid Creek	l	Epxoy deck seal	0.270 (Fed) <u>0.068</u> (State) 0.338 TOTAL						
STATE TRUNK	STATE TRUNK 3R STRUCTURE PROJECTS													
					* FISCAL YEAR 2009 *									
P 0016()67	6492	Pennington	0.0	US16	Non Federal-Aid County Rd over US 16 1.9 S of SD44		Epoxy deck seal & modify joints	0.131 (Fed) 0.033 (State) 0.164 TOTAL						

PROJECT NUMBER	PCEMS	COUNTY	LENGTH (mi.)	ROUTE NO.	LOCATION OF PROJECT	TYPE OF IMPROVEMENT (FEDERAL FUNDS)	TOTAL COST (MILLIONS)					
RAILROAD CROSSING IMPROVEMENTS												
					* FISCAL YEAR 2006 *							
PP 000S(152)	5159	Butte, Fall River, Lawre Meade, Pen Custer	•		Dakota, Minnesota & Eastern Railroad Crossings, from Nebr. S of Oelrichs to Wyoming NW of Belle Fourche	Replace railroad crossing, crossbuck signs	0.025 (Fed) 0.003 (State) 0.028 TOTAL					
					* FISCAL YEAR 2007 *							
PS 8052(48)	5163	Pennington	0.0		Maple Avenue E of East Blvd in Rapid City DM&E #190-261W & #190-262D	Railroad crossing rehabilitation	0.135 (Fed) 0.015 (State) 0.150 TOTAL					
URBAN SYSTE	MS PR	OJECTS	(STP)									
					* FISCAL YEAR 2007 *							
P 1648(00)	H020	Pennington	0.4		Anamosa St. from LaCrosse to Herman Street	Widening, grading, curb & gutter, storm sewer, sidewalk, PCC paving, ROW, & roadway lighting	0.000 (Fed) <u>1.300</u> (State) 1.300 TOTAL					
					* FISCAL YEAR 2008 *							
P 1648(00)	H021	Pennington	0.30		Anamosa Street from Haines Avenue to Midway Street	Grading, widening, storm sewer, curb & gutter, PCC paving, intersection improvements, traffic signals, roadway lighting and sidewalks	0.000 (Fed) <u>1.200</u> (State) 1.200 TOTAL					
					* FISCAL YEAR 2009 *							
P 1648(00)	005V	Pennington	0.4		Anamosa Street from Midway Street to Herman Street	Grading, widening, curb & gutter, PCC paving, storm sewer, intersection improvements, traffic signals, sidewalks & roadway lighting	1.639 (Fed) 0.161 (State) 1.800 TOTAL					

PROJECT NUMBER	PCEMS	COUNTY	LENGTH (mi.)	ROUTE NO.	LOCATION OF PROJECT		TYPE OF IMPROVEMENT (FEDERAL FUNDS)	TOTAL COST (MILLIONS)
URBAN SYSTE	MS PR	OJECTS	(STP) (c	con't)				
			(==)(=		* FISCAL YEAR 2010 *			
P 8052(00)		Pennington	1.1		Mall Drive from Haines Avenue to LaCrosse Street		Grading (2 lanes to 4 lanes), traffic signals, curb & gutter, storm sewer, sidewalk, PCC paving & lighting	0.000 (Fed) <u>2.800</u> (State) 2.800 TOTAL
ROADWAY SA	FETY	IMPROV	EMENT	'S				
					* FISCAL YEAR 2006 *			
P-PH 0044(31)43	5617	Pennington	0.4	SD44	Mt. View Rd. from N of Jackson Blvd. intersection to S of Chicago St, Intersections of Mt. View/W. Main & Mt. View/Omaha		Urban reconstruction (from N of Jackson Blvd. intersection to S of Chicago St. intersection), upgrade signal heads, controller & loops (intersection of Mt. View/W Main) & signal upgrade (Mt. View/Omaha)	0.756 (Fed) <u>0.014</u> (State) 0.770 TOTAL
		Also funde		rial Canatr	ustion/Pagenetruction Projects	4.066		roject Cost 5.738
			мајог Апе	riai Constr	ruction/Reconstruction Projects	4.968	3	5./38
IM-PH 90-1(61)49 P-PH 0079(49)85	5586 6951	Meade	2.6	190 SD79	I-90, Exit 51 at Black Hawk & SD79 North and south bound lanes from Black Hawk Creek Structure to I-90	•	I-90, Reconstruct interchange, Strs, & Mainline east and west bound lanes, SD 79 portion, reconstruct	3.016 (Fed) 0.240 (State) 3.256 TOTAL
		Also funde	d in:					
			Interstate 3 Minor Arte	_	am ruction/Reconstruction Projects	13.118 2.009		roject Cost 18.383
					* FISCAL YEAR 2007 *			
PH 0044(21)48	5677	Pennington	0.0	SD44	Intersection of Valley Dr./SD 44		Traffic signals	0.117 (Fed) <u>0.013</u> (State) 0.130 TOTAL

PROJECT NUMBER	PCEMS	COUNTY	LENGTH (mi.)	ROUTE NO.	LOCATION OF PROJECT		TYPE OF IMPROVEMENT (FEDERAL FUNDS)		TOTAL COST (MILLIONS)		
ROADWAY SAFETY IMPROVEMENTS (con't) * FISCAL YEAR 2007 * (con't)											
PH 0238(01)44	00DW	Pennington	0.0	SD238	Intersection of SD 238/Valley Dr.		Traffic signals		0.117 (Fed) <u>0.013</u> (State) 0.130 TOTAL		
P-PH 8052(17)	6292	Pennington	1.2		East 53rd Street (Reservoir Rd) from SD44 N to Twilight Drive		Grading, base course, curb & gutter, storm sewer & asphalt concrete surface		1.395 (Fed) <u>0.155</u> (State) 1.550 TOTAL		
		Also funde		condary a	nd Off System Projects	1.150		al Projed	ct Cost 2.700		
PH 1714(03)		Pennington	0.0		Intersection of Sheridan Lake Rd. & W. Main		Upgrade traffic signals, pavement marking & ADA		0.117 (Fed) <u>0.013</u> (State) 0.130 TOTAL		
	IDEAC			DD O IE							
CONTRACT SU	J RFAC	E TREAT	IMENT	PROJE	* FISCAL YEARS 2006 - 2010 *						
					No projects identified						
COUNTY SECONDARY AND OFF SYSTEM PROJECTS											
					* FISCAL YEAR 2006 *						
BRO 8052(56)	H100	Pennington	0.2		Structure over Rapid Creek on Creek Drive		Structure & approach grading		0.218 (Fed) <u>0.055</u> (State) 0.273 TOTAL		

					_000 _010			
PROJECT NUMBER	PCEMS	COUNTY	LENGTH (mi.)	ROUTE NO.	LOCATION OF PROJECT		TYPE OF IMPROVEMENT (FEDERAL FUNDS)	TOTAL COST (MILLIONS)
COUNTY SEC	CONDAF	RY AND C	FF SYS	TEM PRO	JECTS (con't)			
					* FISCAL YEAR 2007 *			
P-PH 8052(17)	6292	Pennington	1.2		st 53rd Street (Reservoir Rd) m SD44 N to Twilight Drive	S	Grading, base course, curb & gutter, torm sewer, & asphalt concrete urface	0.942 (Fed) <u>0.208</u> (State 1.150 TOTA
		Also funde	d in·				Total Pr	oject Cost
Roadway Safety Impr				Safety Improve	ment	1.550	Total 1	2.700
					* FISCAL YEAR 2009 *			
BRO 8052()	H081	Pennington	0.2		ucture on Spruce Street over a ek in Box Elder	S	structure & approach grading	0.132 (Fed) <u>0.033</u> (State 0.165 TOTA
P 6480(04)	5777	Pennington	13.7		eridan Lake Rd. from the Rapid y Limits west to the Jct. of US 38		Grading & AC surfacing	0.193 (Fed) 0.042 (State 0.235 TOTA
UNCLASSIFII	ED HIGI	H PRIOR	ITY LO	CAL PROJ	ECTS			
				*	FISCAL YEARS 2006 - 2010 * No projects identified			
TRANSPORT	ATION 1	ENHANC	EMENT	' PROJEC'	ΓS			
		,, ,			* FISCAL YEAR 2006 *			
P OENH(152)	00C5	Pennington	0.0		om the intersection of Plateau Land ending 500' east of Reservoir R	ld. o	nstallation of concrete culvert,pavement f aggregate & construction of 8' wide oncrete path & installation of drainage alets for storm water	0.367 (Fed) 0.083 (State) 0.450 TOTA

Rapid City Area Transportation Improvement Program 2006 - 2010

PROJECT NUMBER

PCEMS COUNTY

LENGTH (mi.)

LOCATION OF PROJECT

TYPE OF IMPROVEMENT (FEDERAL FUNDS)

TOTAL COST (MILLIONS)

STATE SECONDARY CONSTRUCTION/RECONSTRUCTION/RESURFACING PROJECTS

ROUTE

NO.

* FISCAL YEARS 2006 - 2010 *

No projects identified

LOCAL FUNDING/OTHER

* FISCAL YEARS 2006 - 2010 *

No projects identified

Meade County

Asphalt Maintenance & Construction Recommendations

2006

Anderson Road	
Patching, crack & chip sealing	\$39,225
Deadwood Avenue N.	, ,
Patching, crack & chip sealing	\$31,396
Elk Creek Road	
Patching, crack & partial chip sealing	\$66,584
Erickson Ranch Road Patching, crack sealing	\$39,304
Haines Avenue	Ψ55,504
Crack & chip sealing	\$85,380
Peaceful Pines	, ,
Crack sealing	\$ 3,500
Stage Stop Road	_
Crack sealing	<u>\$ 900</u>
2006 Construction Cost Estimate	\$266,289
2007	
Anderson Road	\$10.900
	\$10,900
Anderson Road Crack sealing Deadwood Avenue N. Crack sealing	\$10,900 \$ 2,500
Anderson Road Crack sealing Deadwood Avenue N. Crack sealing Elk Creek Road	\$ 2,500
Anderson Road Crack sealing Deadwood Avenue N. Crack sealing Elk Creek Road Crack sealing	
Anderson Road Crack sealing Deadwood Avenue N. Crack sealing Elk Creek Road Crack sealing Erickson Ranch Road	\$ 2,500 \$19,200
Anderson Road Crack sealing Deadwood Avenue N. Crack sealing Elk Creek Road Crack sealing Erickson Ranch Road Crack sealing	\$ 2,500
Anderson Road Crack sealing Deadwood Avenue N. Crack sealing Elk Creek Road Crack sealing Erickson Ranch Road	\$ 2,500 \$19,200
Anderson Road Crack sealing Deadwood Avenue N. Crack sealing Elk Creek Road Crack sealing Erickson Ranch Road Crack sealing Peaceful Pines Chip sealing Stage Stop Road	\$ 2,500 \$19,200 \$ 6,000
Anderson Road Crack sealing Deadwood Avenue N. Crack sealing Elk Creek Road Crack sealing Erickson Ranch Road Crack sealing Peaceful Pines Chip sealing	\$ 2,500 \$19,200 \$ 6,000

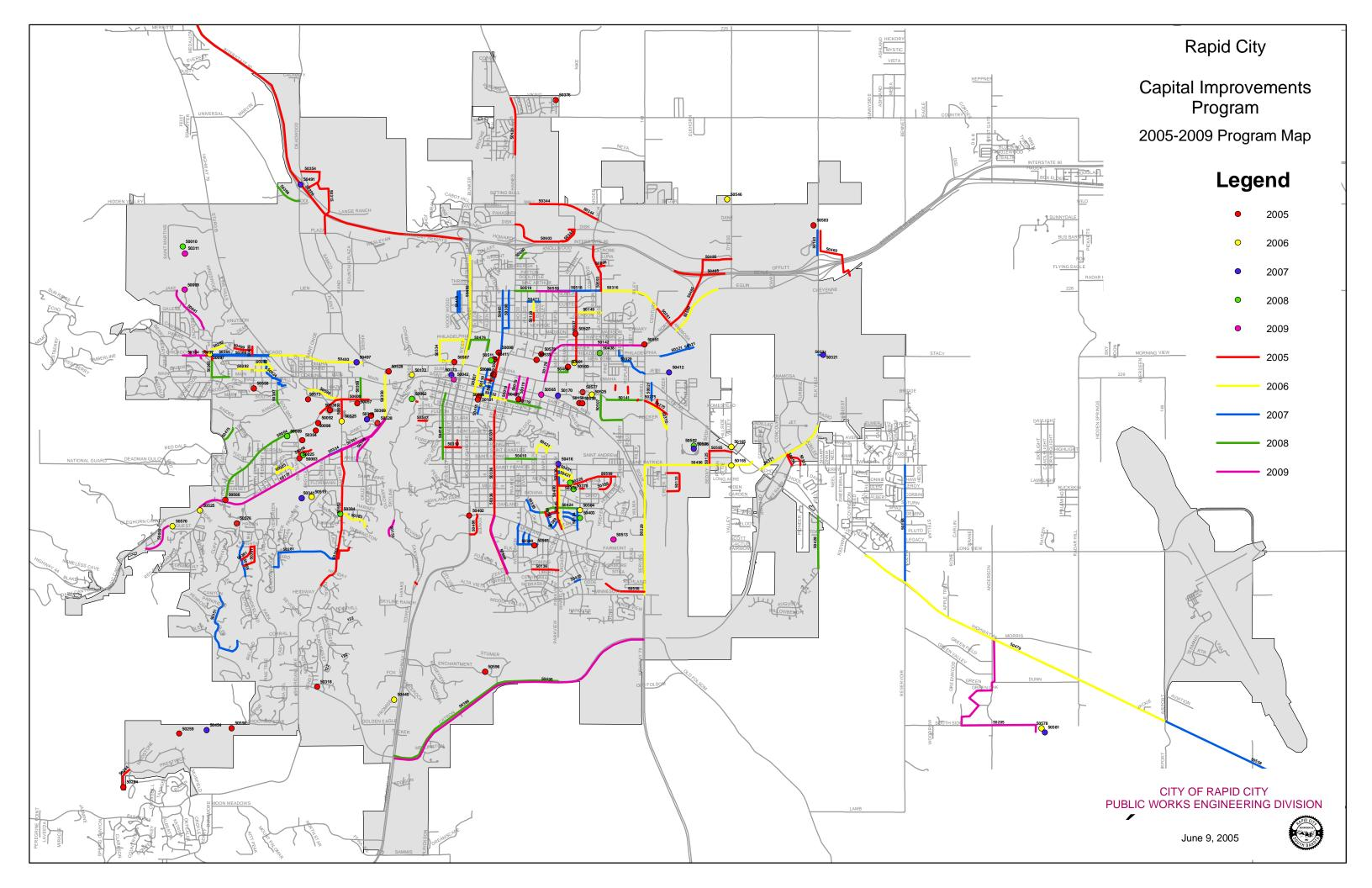
2008

Anderson Road	
Asphalt overlay Deadwood Avenue N.	\$39,827
Asphalt overlay	\$65,170
Elk Creek Road Partial overlay	\$124,910
Partial overlay	\$70,601
Haines Avenue Crack sealing	\$ 1,250
Ridgeview Drive Process in place & asphalt	\$68,869
Spring Valley Road Process in place & asphalt	<u>\$109,561</u>
2008 Construction Cost Estimate	\$480,188
2009	
Haines Avenue Chip sealing	<u>\$105,000</u>
2009 Construction Cost Estimate	\$105,000
2010	
Anderson Road	
Crack sealing Deadwood Avenue N.	\$ 6,813
Crack sealing Elk Creek Road	\$ 3,125
Patch & crack sealing Erickson Ranch Road	\$59,000
Crack sealing	\$ 7,500
Peaceful Pines Crack sealing	\$ 4,375
Stage Stop Road Crack sealing	<u>\$ 1,125</u>
2010 Construction Cost Estimate	\$81,938

TRANSPORTATION IMPROVEMENT PLAN FOR PENNINGTON COUNTY 2006-2010

Year	Project	PCEMS	Length	Number	Location	Type of Improvement	Estimated Cost	Unorg Road Reserves	Rd & Brdg Unobligated Reserves	Safety Enhancement	Federal Bridge Funds	Federal Enhancement Funds	Forest Highway Funds	STP Funds	Rd & Brdg	Total Funding
2006	P OENH(138)	H114	1.0		Irrigation Ditch S of Twilight Dr in Rapid City	Rapid City Bike Path	\$950,000				Tunus	\$380,000	runds		\$111,111	\$491,111
2006	BRO 8052(50)	H063	0.2	52-719-310	Structure 10.8 E & 2 S of New Underwood over Creek	Structure & Approach Grading	\$145,000				\$116,000			<u></u>	\$29,000	
2006	BRO 8052(51)	H117	0.1	52-940-159	Structure 2 E & 2 N of Creighton over Stockdam Spillway	Structure Rehabilitation	\$55,000				\$44,000	-			\$11,000	
2007	P-PH 8052(17)	6292	1.2		Reservoir Road from SD44 N to Twilight Dr	Grading, Base Course, Curb & Gutter, Storm Sewer, Asphalt Surfacing	\$2,150,000	\$500,000	\$872,504	\$500,000				 	\$277,496	\$2,150,000
2007	BRO 8052()	BL	0.1	52-692-290	Structure 8 1 E of New Underwood (Highway 14/16) over Creek	Structure Rehabilitation	\$55,000				\$44,000			-	\$11,000	\$55,000
2007	BRO 8052()	ВМ	0.1	52-677-290	Structure 6 7 E of New Underwood (Highway 14/16) over Creek	Structure Rehabilitation	\$55,000				\$44,000				\$11,000	\$55,000
2007	BRO 8052()	BN	01	52-666-290	Structure 5.6 E of New Underwood (Highway 14/16) over Creek	Structure Rehabilitation	\$55,000				\$44,000				\$11,000	\$55,000
2008	BRO 8052()	во	01	52-312-433	Structure 0.8 W of Keystone over Battle Creek	Structure Rehabilitation	\$55,000			_	\$44,000				\$11,000	\$55,000
2008	BRO 8052(45)	5555	0.2	52-645-305	Structure 1 0 S & 3.5 E of New Underwood over Box Elder Creek	Structure & Approach Grading	\$247,000				\$197,600	-			\$49,400	· · · · · · · · · · · · · · · · · · ·
2008	BRF 6404()	AO	0.2	52-319-268	Structure 1.1 E & 3 N of Johnson Siding over Box Elder Creek	Structure Rehabilitation	\$45,000				\$36,000				\$9,000	\$45,000
2008	P 6403()	6364	2.5		Deerfield Road from Hill City Northwest	Grading, Drainage, Base Course, & Asphalt Surface	\$3,000,000						\$2,400,000	\$600,000		\$3,000,000
2009	P 6480(4)	5777	2.5		Sheridan Lake Road from Alberta Drive to Victoria Lake Road	Grading, Base Course, Curb & Gutter, Storm Sewer, Asphalt Surfacing	\$2,500,000		\$600,000					\$1,900,000		\$2,500,000
2012			9.5		South Rochford Road from Rochford south to end of Deerfield Road asphalt	Grading, Dramage, Base Course, & Asphalt Surface	\$10,200,000							<u>. </u>		Unfunded
2013			5.4		Rochford Road from Rochford east to the Lawrence County Line	Grading, Drainage, Base Course, & Asphalt Surface	\$5,800,000									Unfunded
2014			9.8		Mystic Road from Rochford Road south to the Tigerville Junction	Grading, Drainage, Base Course, & Asphalt Surface	\$10,300,000	· • • · · · · · · · · · · · · · · · · ·								Unfunded

Prepared March 31, 2005



	2003-2	1003		
Project Name	CIP Project Number	Years of Construction	Estimated Project Cost	Components
11th St RR Crossing	50173	2007	\$90,000	SDDOT
11th St. Sanitary Sewer Recons.	50567	2005	\$56,000	Sewer
1st St. & Philadelphia Sewer Main Replacement	50579	2005	\$130,000	Sewer
2005 Private Utility Trench Compaction Testing	50586	2005	\$9,980	Water
2nd, 3rd & 4th Streets Recons., KC to Omaha	50019	2009	\$500,000	Drainage, Streets, Sewer, Water
38th St. Walk Bridge Replacement	50550	2005	\$100,000	MIP
44th St. Recons., W. Chicago to W. Main	50365	2007-2008	\$785,000	Drainage, Streets, Sewer, Water
5th St. Bridge Deck Repair	50525	2005-2006	\$200,000	Streets
5th St. Panel Repairs	50336	2005	\$395,000	Streets
6th St. Memorial Park Water Main Transmission Main Recons.	50439	2005	\$638,380	Water
7th St. Improvements	50415	2007	\$100,000	Streets
Anamosa St. Recons., Haines to Midway St.	50519	2005, 2008	\$1,593,000	Sewer, Water
Anamosa St. Recons., La Crosse to Herman	50518	2005, 2007	\$1,653,000	Sewer, Water
Anamosa St. Recons., Midway to Herman	50559	2005, 2009	\$2,268,000	Sewer, Water
Arrowhead 10" Water Main Loop	50281	2007	\$280,000	Water
Auto Irrigation - Various Locations	50097	2005-2006, 2008	\$35,000/yr	Govt Bldgs
Bike Path Expansion, W Rapid Creek Area	50050	2009	\$80,000	Parks/Rec
Bike Path Extension, Robbinsdale Park	50513	2009	\$60,000	Parks/Rec
Bike Path Improvements, 5th St/Oakland Area	50508	2009	\$150,000	Parks/Rec
Bike Path Improvements, Fairgrounds Area	50507	2008	\$50,000	Parks/Rec
Block 8 Alley Paving - West Blvd Addn.	50595	2005	\$67,000	Sewer
Box Culvert @ Cambell (Element 5)	50020	2006-2007	\$715,000	Drainage, SDDOT
Box Culvert @ SD Hwy 44 East of Cambell (Element 3)	50021	2007	\$570,000	Drainage, SDDOT
Box Elder Drainage Basin Plan	50360	2006	\$100,000	Drainage
Camp Rapid Water Main	50598	2005-2006	\$380,000	
Canyon Lake Dam Maintenance	50576	2005	\$56,000	Drainage
Canyon Lake Dr. PCCP Panel Repair	50588	2005	\$20,000	
Canyon Lake Dr. Water Main Recons.	50004	2007-2008		Drainage, Streets, Sewer, Water
Canyon Lake Dr./Sheridan Lake Rd Irrigation	50600	2005		Govt Bldgs
Canyon Lake Height Sanitary Sewer Extension	50361	2005		Assessed
Cast-iron Water Main Replacement, Various Locations	50322	2007-2008	\$1,850,000	Water

	2000 2			-
Project Name	CIP Project Number	Years of Construction	Estimated Project Cost	Components
Catron/Hwy 16B Sanitary Sewer Interceptor Extension	50396	2007-2008	\$1,150,000	Sewer
Cemetery Rd Paving & Irrigation	50090	2005-2007	\$35,000/yr	Govt Bldgs
Centennial St. Improvements, Elm to Michigan	50425	2007	\$35,000	Streets
Centre St. Recons., La Crosse to Cambell	50141	2008	\$1,550,000	Drainage, Streets, Sewer, Water
Centre St. Sewer Extension	50275	2005	\$303,430	Sewer
Chapel Lane Bridge Widening/Rehab	50016	2005	\$405,000	Streets
Chip Seal Streets (Various Locations)	50584	2005	\$25,000	Streets
Clark St. Sanitary Sewer Extension	50587	2005	\$100,000	Sewer
Cold Storage	50158	2005	\$100,000	Govt Bldgs
College & Willsie Ave Water Main Recons.	50471	2007	\$350,000	Streets, Sewer, Water
Colorado, Wisconsin & Maple Water Main Recons.	50390	2006-2007	\$475,000	Streets, Sewer, Water
Construction Fee Determinations	50571	2005	\$34,412	Sewer, Water
Corral Dr. Recons.	50151	2007	\$150,000	Streets
Country Rd. Lift Station Improvements	50376	2005	\$1,230,000	Sewer
Creek Dr. Bridge Replacement	50309	2005-2006		SDDOT, Streets, Water
Cross St. RR Crossing	50172	2006	\$75,000	SDDOT
CSAC Sidewalk Recons.	50589	2005	\$27,000	SDDOT
Dahl Fine Arts Center Expansion	50101	2005	\$3,080,000	2012
Dakota De. Water Main Recons., W. Main to CLD	50399	2007-2008	\$98,000	Water
Design Criteria Manuals	50574	2005	\$180,000	Streets, Sewer, Water
Dinosaur Park ADA Compliance	50062	2008	\$75,000	Parks/Rec
Disk Drive Sidewalk	50603	2005	\$72,000	Assessed
Dover Drainage Improvements	50025	2005-2006	\$602,500	Drainage, Streets, Sewer, Water
Downtown Alleys Recons.	50379	2005-2009	\$50,000/yr	
Drainage MIP	50006	2006	\$25,000/yr	
E. 53rd St., Hwy 44 to Twilight Dr.	50168	2007	\$2,809,000	
E. Anamosa Extension, Century Rd. to La Crosse	50316	2005-2006	\$6,884,000	
E. Anamosa St. Extension, E. North to Century Rd	50261	2005-2006		Streets, Water
E. Idaho & Maple St. Water Main Recons.	50591	2005	\$142,045	
E. North Recons., Rapid Creek to Cambell	50142	2008-2009		Drainage, Streets, Sewer, Water
E. Oakland Utilities Recons.	50424	2007-2008	\$400,000	Streets, Sewer, Water

	2005-2	000	1	1
Project Name	CIP Project Number	Years of Construction	Estimated Project Cost	Components
E. St. Anne, Birch, & Bellview Utilities	50421	2005-2006	\$1,170,000	Streets, Sewer, Water
E. St. Charles Waterline (TID 48)	50585	2005	\$65,000	Water
E. St. Louis Recons.	50468	2007-2008	\$430,000	Drainage, Streets, Sewer, Water
East Blvd, Quincy to Rapid Creek Recons.	50565	2008-2009	\$975,000	Drainage, Streets, Sewer, Water
Eglin St. Recons E. North to DOT Entrance	50560	2006	\$1,134,000	Sewer, Water
Elk Vale Low Level Reservoir	50321	2006-2007	\$2,750,000	Water
Elk Vale Park Subdivision Utilities	50546	2006	\$170,000	Sewer, Water
Elk Vale Rd., I-90 to City Limits - Exit 61	50143	2006-2007	\$15,361,000	SDDOT, Streets, Drainage
Elk Vale Water Main Loop	50371	2006	\$495,000	Water
Elm Ave 20" Water Main Cathodic Protection Rehab	50480	2005	\$130,000	Water
Elm Ave. Recons., E. Utah to Meade	50145	2005-2006	\$101,500	Drainage, Streets, Sewer, Water
Elm Ave. Recons., Meade to St. Patrick	50130	2006-2007	\$1,175,000	Drainage, Streets, Sewer, Water
Elm Ave/St. Patrick St. Intersection Improvements	50416	2006-2007	\$382,000	Streets, Water
Enchantment Rd Drainage Repair	50596	2005	\$33,250	Drainage
Exit 55, Deadwood Ave, Traffic Signal Improvements	50491	2007	\$260,000	SDDOT
Fairgrounds East Drainage Improvements	50544	2005	\$86,800	Drainage, Water
Fairmont Blvd/Hwy 16 Intersection Improvements	50402	2005	\$212,000	SDDOT, Streets
Farlow Water Main Recons.	50388	2007	\$165,000	
Farnwood/Rapp/Anamosa Intersection Improvements	50286	2005	\$290,000	Streets, Sewer, Water
Franklin St. Recons., Mt. Rushmore to 11th	50310	2005-2006	\$573,542	Drainage, Streets, Sewer, Water
Geotechnical Investigations Program	50592	2005-2009	\$30,000/yr	Streets, Sewer, Water
Girl Scouts Gallery Bldg Recons.	50341	2006-2007	\$235,000	Water
Grandview Tennis Courts Recons.	50501	2005	\$25,000	Parks/Rec
Haines Ave. Recons., Viking to Northridge	50131	2005	\$2,378,000	Drainage, Sewer, Water
Halley park Irrigation	50042	2009	\$50,000	Parks/Rec
Herman Street Drainage Improvements	50601	2005	\$3,000	Drainage
Hwy 16B, from Hwy 16 to Hwy 79	50495	2009		SDDOT, Sewer, Water
Hwy 44 Recons., From PCC Pave. To Airport	50479	2005-2006		SDDOT, Sewer, Water
Hwy 44 Resurfacing, Airport Rd to Farmingdale	50558	2007	\$2,696,000	SDDOT
I-190 Pavement Restoration	50492	2006	\$264,000	SDDOT
I-90, Black Hawk to I-190	50228	2005	\$5,447,000	SDDOT

	2003-2			
Project Name	CIP Project Number	Years of Construction	Estimated Project Cost	Components
In-line Hockey	50512	2008	\$50,000	Parks/Rec
Intersection of Cambell & E North Improvements	50551	2005	\$202,000	SDDOT, Sewer, Water
Jackson Blvd Recons. Chapel Ln. to Mt. View	50177	2008-2009		SDDOT, Sewer, Water
Jackson Blvd Recons. Mt. View to SLR	50351	2008-2009	\$2,310,000	Drainage, SDDOT, Sewer, Water
Jackson Springs Water Treatment	50570	2005-2007	\$17,400,000	Water
Jamie Johnson Lighting	50083	2008	\$50,000	Parks/Rec
Jolly Lane Recons., Hwy44 to Back Nine Dr.	50428	2007-2008	\$815,000	Streets
Kansas City St., 5th to 8th St.	50132	2005-2006	\$1,129,585	Drainage, Streets, Sewer, Water
Kansas City St., E. Blvd to 5th St.	50119	2008	\$835,000	Drainage, Streets, Sewer, Water
Knollwood Outfall, Elements 2 & 20	50312	2005-2007	\$2,430,000	Drainage
Knollwood St. Realignment at Haines	50380	2007-2008	\$355,000	Streets
La Crosse St. Water System Improvements	50459	2009	\$60,000	
La Crosse/ Philadelphia Drainage Improvements	50438	2007-2008	\$160,000	Drainage, Sewer, Water
Lange Rd Relocation at Exit 55	50354	2005	\$282,168	Streets, Sewer
Lemmon Ave Recons., College to Monroe	50120	2005-2006	\$2,399,836	Drainage, Streets, Sewer, Water
Lime Creek Drainage, Lime Creek To Brookside	50024	2005-2007	\$620,000	Drainage
Lime Creek Metering Dam (Element 388) Construction	50009	2005, 2007, 2009	\$515,000	Drainage
Lime Creek Metering Dam (Element 389)	50010	2005, 2007-2008	\$490,000	Drainage
Lombardy Dr. Recons.	50133	2005		Streets, Sewer
Mall Dr. Extension Phase 1, E. North to Dyess	50485	2005		SDDOT, Sewer, Water
Mall Dr. Water Main loop	50344	2005		Streets, Sewer, Water
Maple Ave. RR Crossing	50170	2007	\$171,600	SDDOT
Materials Investigation/Testing Program	50592	2005-2009		Drainage, Streets, Sewer, Water
McKeague Field Improvements	50509	2008		Parks/Rec
Meade Channel, Birch St. Crossing Improvements	50378	2007-2008	\$165,000	
Meade St. Recons., Elm to Hawthorne	50325	2005		Drainage, Streets, Sewer, Water
Meade St. Sidewalk	50599	2005	\$30,000	
Memorial Park & Dilger Ave Water Main Recons.	50465	2006-2007		Drainage, Streets, Sewer, Water
Memorial Park Fountain Renovation	50511	2008	' '	Parks/Rec
Metering Dam Expansion, SLR & Minnewasta	50384	2007-2008	\$315,000	
Metering of City Facilities	50304	2005-2008	\$25,000/yr	Water

	2003-2	000		
Project Name	CIP Project Number	Years of Construction	Estimated Project Cost	Components
Mill & Overlay, Various Locations	50549	2005-2009	\$300,000/yr	Streets
Milwaukee St. RR Crossing Improvements	50527	2005	\$82,500	SDDOT
Milwaukee St. Sewer Recons.	50337	2005	\$350,000	Streets, Sewer, Water
Minnewasta St. Utilities	50383	2006	\$221,000	Streets, Water
Miscellaneous Improvement Projects	50298	2005-2009	\$50,000/yr	MIP
Mt. Rushmore (US16) Repairs, Kansas City to Omaha	50557	2006	\$50,000	SDDOT
Mt. View Drainage Improvements	50349	2007, 2009	\$385,000	Drainage
Mt. View Recons., RR to Jackson Blvd	50350	2005-2006	\$5,787,750	SDDOT, Sewer, Water
N. 39th and Clover Recons.	50409	2005	\$228,000	Streets, Sewer, Water
N. Deadwood Ave. Area Sewer Extension	50315	2005	\$15,305	Water
N. Elk Vale Lift Station Odor Control	50583	2005	\$15,000	Sewer
N. Elk Vale Sewer Main Extension	50469	2005	\$711,899	Sewer
Nevada, Idaho, & Ivy St. Recons.	50134	2006-2007	\$1,025,000	Drainage, Streets, Sewer, Water
New York St. Park Improvements	50503	2006	\$90,000	Parks/Rec
New York St. RR Crossing Improvements	50533	2005	\$75,000	SDDOT
North St. Water Recons.	50476	2007-2008	\$150,000	Water
Oakland St./Oakland Dr. Water Main Recons.	50389	2007	\$530,000	Streets, Sewer, Water
Omaha St. Beautification/historic Preservation	50411	2005	\$729,330	Parks/Rec, Omaha Project
Omaha/Mt. View Detention Pond	50528	2005	\$100,000	Drainage
Out-of-the-Dust Various Locations	50297	2005-2009	\$50,000/yr	MIP
Oversize Reimbursement	50295	2005-2009	\$250,000/yr	Water
Oversize Reimbursement	50293	2005-2009	Approx. \$300,000/yr	Sewer
Parkland Acqusistion	50061	2005-2008	Approx. \$30,000/yr	Parks/Rec
Parks & Recreation MIP Various Locations	50538	2005-2008	\$70,000/yr	Parks
Pavement Marking Paint Contract	50594	2005-2009	\$100,000/yr	
Pavement Marking Tape Contract	50593	2005-2009	\$50,000/yr	
PCC Pavement Maintenance, Various Locations	50445	2006-2009	\$400,000/yr	
Playground Improvements	50057	2005		Parks/Rec
Promise Rd Detention Pond	50440	2006		Drainage
Public Safety Building	50499	2005		Govt Bldgs
Raider Rd. Water Main Looping	50475	2007-2008	\$240,000	Drainage, Water, Streets

	2003-2		T.	
Project Name	CIP Project Number	Years of Construction	Estimated Project Cost	Components
Red Rock Estates Detention Ponds	50259	2005	\$265,000	Drainage
Red Rock Water Reservoir	50284	2005	\$3,500,000	Water
Restrooms Rehab, City-wide	50505	2007	\$160,000	Parks/Rec
Robbinsdale Park Detention Pond Improvements	50403	2007-2008	\$320,000	Drainage
Robbinsdale Park Restrooms & Shelters	50504	2006	\$200,000	Parks/Rec
Roof Replacements	50098	2005-2009	\$100,000-\$200,000/yr	Govt Bldgs
S Robbinsdale Channel Improvements, Elements 2 & 4	50556	2005	\$146,600	Drainage
Sanitary Sewer Collection System Master Plan	50326	2005-2006	\$350,000	Sewer
Sedivy Lane, St. Pat to St. Charles	50125	2005	\$364,650	Drainage, Streets, Sewer, Water
Sewer Main Recons., Various Locations	50323	2006-2008	\$1,100,000	Sewer
Sewer Service Lines Matching Funds	50292	2006-2008	\$100,000/yr	Sewer
Sheridan Lake Rd. Panel Replacements, North Phase	50552	2005	\$170,119	Streets
Sheridan Lake Rd./Vista Hills Water Main Extension	50260	2005	\$220,000	Water
Silver St. & Gold St. Utilities Recons.	50418	2006-2007	\$2,695,000	Drainage, Streets, Sewer, Water
Sioux San Dr. Water Main Recons.	50387	2008	\$215,000	Water
Skyline Dr. Recons. Phase 1	50153	2008-2009	\$800,000	Streets
Skyline Dr. Water Main Extension	50575	2005	\$66,000	Water
Skyline Dr./Tower Rd Intersection	50405	2005	\$50,000	Streets
Sports Facility Grant	50577	2005-2008	\$50,000/yr	Parks/Rec
St. Andrew Recons.	50410	2007-2008	\$610,000	Streets, Sewer, Water
St. Martin's Detention Pond 305	50311	2006, 2008-2009	\$615,000	Drainage
St. Pat (SD238) Resurfacing, Cambell to Hwy 44	50496	2006	\$1,288,000	SDDOT
Star of the West Irrigation Improvements	50506	2007		Parks/Rec
Star of the West Landscaping	50502	2008	\$100,000	Parks/Rec
Station Place Street and Utilities Recons.	50367	2009	\$148,000	Streets, Sewer, Water
Stoney Creek Water Booster & Well House	50318	2005-2006	\$1,375,000	
Tallent St. Water Main Recons.	50358	2005		Drainage, Streets, Sewer, Water
Texas St. Recons., Arizona to Parkview	50136	2005		Streets, Sewer, Water
Tower Rd. Recons., Cathedral Dr. to Bridge	50486	2005	\$90,127	Streets
Twilight Dr. Extension to Elk Vale	50353	2005	\$350,000	
Universal Dr. Recons., Deadwood to City Limits	50398	2007-2008	\$615,000	Streets

Capital Improvement Plan (CIP) 2005-2009

City of Rapid City

	2005-2	009		
Project Name	CIP Project Number	Years of Construction	Estimated Project Cost	Components
US 16B (Cambell St.) Minnesota to St. Pat.	50229	2005-2006	\$5,834,305	Drainage, SDDOT, Sewer, Water
Valley Dr. Signalization, St. Pat & Hwy 44	50165	2006	\$160,000	SDDOT
Van Buren St., Milwaukee to La Crosse	50149	2005-2006	\$527,725	Drainage, Streets, Sewer, Water
Viewfield Detention Dam Outlet Structure	50412	2005, 2007	\$120,000	Drainage
W Chicago Recons., 44th St. to Seeaire	50137	2005	\$1,501,876	Drainage, Streets, Sewer, Water
W Chicago RR Bridge Deck Repairs.	50497	2007	\$700,000	SDDOT
W Chicago St. Pavement Restoration	50493	2005-2006	\$2,272,000	SDDOT, Sewer, Water
W. Chicago Area Water Main Recons.	50282	2006	\$220,000	Water
W. Chicago St./Drainage Recons., Seeaire to Wedge	50364	2008-2009	\$1,100,000	Drainage, Streets, Sewer, Water
W. Chicago Street Lighting	50366	2006-2007	\$165,000	Streets
Water Distribution System Master Plan	50370	2005-2006	\$450,000	Water
Water Rights Acquisition	50303	2006-2008	\$100,000/yr	Water
Water Service Line Matching Fund	50294	2005-2009	\$30,000/yr	Water
Water Well No. 13 (Red Rock)	50454	2007	\$250,000	Water
Well No 5 Pump Replacement	50573	2005	\$62,500	Water
West Blvd. N. Water Main Loop	50334	2006	\$455,000	Water
Wilderness Park Trail	50041	2009	\$50,000	Parks/Rec
Wonderland Dr. Street & Drainage Recons.	50155	2007	\$325,000	Drainage, Water, Streets
WRF Digester Repair & Improvements	50581	2006-2008	\$850,000	Sewer
WRF Paving & Sidewalk Improvements	50578	2006	\$125,000	Sewer
WRF Water Main Extension, Hwy 44 to WRF Facility	50205	2009	\$1,300,000	
WTP Addition Roof Replacement	50369	2005	\$210,000	
WTP Contact Basin & Ceiling Recoat	50319	2007	\$100,000	Water

APPENDIX A

CITY OF RAPID AIR QUALITY POLICY, APPLICABILITY AND DEFINITIONS

Chapter 8.34 of the Rapid City Municipal Code

POLICY, APPLICABILITY AND DEFINITIONS

Sections:

8.34.010 Policy of city. 8.34.020 Applicability. 8.34.030 Definitions.

8.34.010 Policy of city.

In order to maintain a compliance status with the United States Environmental Protection Agency's National Ambient Air Quality Standards and to prevent adverse health effects that result from fugitive emissions and smoke from wood burning and open burning, it is declared to be the policy of the city of Rapid City, South Dakota to achieve and maintain the PM₁₀ and PM₂₅ National Ambient Air Quality Standards by controlling fugitive emissions, open burning and wood burning so as to protect the health and welfare of all the people who inhabit the city; to limit environmental damage to plant and animal life within the county; and to promote commercial and industrial development while limiting environmental degradation; and to educate the residents of the city on air quality issues. This policy is to be achieved and maintained through the development and implementation of programs of education, air pollution prevention, abatement and control. It is the purpose of Chapters 8.34 through 8.44 to provide for a program of fugitive emissions control by applying reasonable available control technology and solid fuel smoke abatement. (Ord. 3825 (part), 2002: Ord. 3597 (part), 2000)

8.34.020 Applicability.

Chapters 8.34 through 8.44 pertaining to air quality compliance to control particulate matter shall apply to:

A. The portion of the city of Rapid City corporate limits contained within the geographic area legally described as: the northwest corner of Section 15, Township 2 North, Range 6 East to the northeast corner of Section 14, Township 2 North, Range 8

East, to the southeast corner of Section 35, Township 1 North, Range 8 East to the southwest corner of Section 34, Township 1 North, Range 6 East, to the northwest corner of Section 15, Township 2 North, Range 6 East and those portions of Sections 10, 11 and 12 of Township 2 North, Range 6 East, Sections 7, 8, 9, 10, 11 and 12 of Township 2 North, Range 7 East, Sections 7, 8, 9, 10 and 11 of Township 2 North, Range 8 East lying within Pennington County;

- B. Smoke from solid burning devices and open burning;
 - C. Construction permits;
- D. Parking lot permits (paved parking lots or graveled lots);
- E. Compliance plans for continuous operations. (Ord. 4020, 2004; Ord. 3693 (part), 2001: Ord. 3597 (part), 2000)

8.34.030 Definitions.

Air Quality Board.

- 1. There is created an air quality board consisting of seven voting members and three ex-officio members.
- a. The composition and further requirements of the seven voting members are as follows:
 - i. Two members representing industry,
- ii. One member representing the engineering profession (member shall have graduated from an accredited college or university with an engineering degree).
- iii. One member representing environmental interests (member shall have an interest and knowledge in environmental issues, preferably air quality issues),
- iv. One member representing homeowners (member shall own a home in the regulated area),
- v. One member representing the business community (member shall be associated with a business in the regulated area),
- vi. One member at large (member shall be selected at large by the county commission);
- 2. Six of the voting members of the air quality board shall be appointed by the mayor of Rapid City and confirmed by the Rapid City council for a term of three years on a staggered term basis. One member

at large will be appointed by the Pennington County Commission for a term of three years. The current board shall continue until their respective terms are up and shall be replaced by application and appointment;

- 3. All voting members shall be residents of the regulated area as defined in Section 8.34.020(A) or the area as regulated in Section 1.02 of Pennington County Ordinance No. 12, and with the exception of the two industry members, shall not derive a majority of their income, either directly or indirectly, from a person, who is subject to regulation by Rapid City Municipal Code Chapters 8.34 through 8.44. For purposes of this section, a person who is subject to regulation by Rapid City Municipal Code Chapters 8.34 through 8.44 does not include one who is regulated solely for a parking lot, open burning, or a solid fuel burning device. Applicants for the above positions, except for industry representative, shall submit a signed statement that they do not derive a majority of their income from a person who is subject to regulation by Rapid City Municipal Code Chapters 8.34 through 8.44. Any further documentation which the Rapid City council or Pennington County Commission may require concerning the applicant's finances are to be considered confidential and shall not be made available to anyone other than the Rapid City council or Pennington County commission.
- 4. The composition and professional associations of the three ex-officio members are as follows:
- a. One member representing state government (Secretary of the Department of Environment and Natural Resources, or designee),
- b. One member representing the city of Rapid City, South Dakota (mayor of Rapid City or designee),
- c. One member representing the Pennington County Commission (chairman of board or designee);
- 5. The duties of the air quality board shall be to review and approve compliance plans, serve as an appeal board, act on enforcement action initiated by the air quality division, and make recommendations to the Rapid City council and Pennington County commission on policies related to the air quality of

the city of Rapid City and Pennington County. The purpose and goal of the decisions made and actions taken by the air quality board shall be to protect and serve the public interest.

"Air quality control zone" means that area as defined in Section 8.34.020(A).

Air Quality Division. There is created the Rapid City air quality division. The air quality division shall be responsible for the administration and enforcement of Chapters 8.34 through 8.44.

"Ambient air" means that portion of the atmosphere outside of buildings to which the general public has access.

"Best management practices" means a storm water technique, measure or structural control that is used for a given set of conditions to manage the quantity and improve the quality of storm water runoff in the most cost-effective manner.

"Burning season" means that period of time from November 1st through March 31st in the following year.

Civil Action. In addition to the penalties set forth in Chapters 8.34 through 8.44 for a smoke abatement violation, the air quality board may bring civil action for appropriate relief including a temporary or permanent injunction to enforce compliance with the provisions of Chapters 8.34 through 8.44.

"Commission" means the Pennington County commission.

"Compliance plan" means the plan prepared for the control and prevention of fugitive emissions from continuous operation activities.

"Construction activity" means any temporary activity which involves the removal or alteration of the natural or pre-existing cover of one acre or more of land. The one acre of surface area is based on a cumulative area of anticipated disturbance to be completed for the entire project. "Construction activity" shall include but not be limited to stripping of topsoil, drilling, blasting, excavation, dredging, ditching, grading, street maintenance and repair, road construction or earth moving. "Construction activity" is generally completed within one year.

"Continuous operating activity" means any activity which may cause particulate fugitive emissions to be released into the ambient air and which is conducted on an on-going basis in the same locality, including, but not limited to, street deicing and traction material activities, loading and unloading of material that may cause fugitive emissions and for a site with ongoing soil fill operations.

"Control measure" means a technique, practice or procedure used to prevent or minimize the generation, emission, entrainment, suspension, and/or airborne transport of fugitive dust.

"Correction action" means actions required by the air quality division or air quality board to correct violations of the Chapters 8.34 through 8.44.

"Council" means the Rapid City council.

"Disturbed area" means a property where the natural or pre-existing cover has been disturbed but not properly reclaimed or stabilized to prevent fugitive emissions.

"Ecosystem management" means those activities employed to maintain or enhance the floral or fauna habitat, or to reduce accumulated natural fuels in an area, and supervised by a local, state or federal land/wildlife management agency.

"Entry on property" means any duly authorized officer, employee or representative of any city or county agency responsible for enforcing Chapters 8.34 through 8.44, after obtaining an escort and complying with safety regulations, may enter and inspect that part of any property, premises or place in which such officer, employer, or representative has reasonable grounds to believe is a source of air pollution or in which such officer, employee or representative has reasonable grounds to believe that the provisions of Chapters 8.34 through 8.44 are not being followed. The entry and inspection may be conducted at any reasonable time, without prior notice, for the purpose of investigating said pollution or of ascertaining the state of compliance with the ordinance. No person shall refuse entry or access to any authorized person who requests entry for the purpose of such an investigation, and who presents appropriate credentials, nor shall any person obstruct, hamper or interfere with any such investigation.

"Erosion control" means the measures that will be used to limit erosion of soil from disturbed areas at a construction site. The purpose of erosion control is to limit the amount and rate of erosion occurring on disturbed areas.

"Fire hazard" means any thing or act, including buildings or flammable materials, which increases or could cause an increase of the hazard or menace of fire to a greater degree than that customarily recognized as normal by persons in the general public.

"Fire department personnel training" means activities designed for the purpose of training fire department personnel and conducted by a fire department.

"Fuel" means solid matter burned in a solid fuel

burning device or under the conditions of open' ing that is limited to the following: untreated wood and lumber, coal and products manufacture for the sole purpose as a fuel. "Untreated wood or lumber" means wood in its natural state that has not been chemically soaked or treated.

"Fugitive emissions" means those particulate emissions which do not pass through a stack, chimney, vent, or other functionally equivalent opening. In the event that any of the particulate emissions included by this definition are regulated by the state of South Dakota, stricter and more extensive requirements for control of such emissions shall be enforced over the less restrictive requirements. Particulate emissions from rock crushers for which a permit to operate has been issued are excluded from this definition.

"Gravel pad" means a layer of washed gravel, rock or crushed rock which is at least two inches or larger in diameter, located at the interface of the construction site and a paved surface. The gravel pad shall be an adequate length to dislodge mud, dirt and/or debris from the tires or motor vehicles, haul trucks and/or equipment prior to leaving the work area.

"Grizzly" means a device, such as rails, pipes or grates, used to dislodge mud, dirt, and/or debris from the tires and undercarriage of motor vehicles and/or haul trucks prior leaving the work site.

"Inappropriate fuel for open burning" includes, but is not limited to: leaf piles, grass clippings, green plants, refuse, paper, rubbish, books, magazines, fiberboard, packaging, rags, fabrics, animal waste, liquid gelatinous hydrocarbons, tar, paints and solvents, chemically soaked or treated wood, plastic or rubber, the materials specified in Section 8.36.020(D), or other materials not listed in the definition of fuel in this section.

"Inappropriate fuel for solid fuel burning devices" includes, but is not limited to: leaves, grass clippings, pine needles, green plants, refuse, paper, rubbish, books, magazines, fiberboard, packaging, rags, fabrics, building materials, animal waste, liquid or gelatinous hydro-carbons, tar, paints and solvents, chemically soaked or treated wood, plastic or rubber,

174-3 (Rapid City 11-0)

the materials specified in Section 8.36.020(D), or other materials not listed in the definition of fuel in this section.

"Manual sweeping" means the use of a hand broom and shovel or bobcat for clean up of soil deposited on a paved surface. This method shall be used only if the area of impact is small or as a precleaning for another clean up method.

"Mechanical sweeping" means the sweeping method used to remove material from a paved surface utilizing a water system and mechanical capture of material to eliminate or reduce fugitive emissions.

"National Ambient Air Quality Standards (for particulates)" means the national primary and secondary ambient air standards for particulate matter as described in the Code of Federal Regulations (CFR), Title 40, Volume 2, Part 50 (July 1, 1997); specifically:

- 1. PM2.5: The annual primary and secondary PM2.5 standards are met when the annual arithmetic mean concentration as determined in accordance with 40 CFR, Part 50, Appendix N (July 1, 1997) is less than or equal to 15.0 micrograms per cubic meter (μh/m3). The twenty-four hour primary and secondary PM2.5 standards are met when the 98th percentile twenty-four hour concentration as deter-mined in accordance with 40 CFR, Part 50, Appendix N (July 1, 1997), is less than or equal to 65 μg/m3.
- 2. PM10: The annual primary and secondary PM10 standards are met when the annual arithmetic mean concentration as determined in accordance with 40 CFR, Part 50, Appendix K (July 1, 1997) is less than or equal to 50 μg/m3. The twenty-four primary and secondary PM10 standards are attained when the expected number of days per calendar year with the twenty-four hour average concentration above 150 μg/m3, as determined in accordance with 40 CFR, Part 50, Appendix N (July 1, 1997), is less than or equal to one.

"Normal agricultural practices" means all activities conducted by the owner or lessee at a site for the production of crops and/or nursery plants.

"Noxious weed" means undesirable vegetation that is characterized by profuse seed production

and/or an ability to spread through rapid growth, making it difficult to control or eradicate through normal management operations.

"Opacity" means the degree to which fugitive emissions reduce the transmission of a light source.

"Open burning" means the burning of any matter in such a manner that the products of combustion resulting from the burning are emitted directly into the ambient air without passage through a stack, duct or chimney.

"Open burning permit" means the permit that must be obtained from the air quality division and completed by any person seeking approval to conduct open burning. The permit provides relevant information regarding a planned open burning activity. Depending on the location of the open burn, a permit may be required by the South Dakota Department of Agriculture, Wildland Fire Suppression Division or Rapid City Department of Fire and Emergency Services.

"Parking lot" means any paved parking lot, one acre or more in size, to which deicing and/or traction materials are applied during adverse weather and any unpaved parking or storage lot, one acre or more in size.

"PM_{2.5}" means particulate matter with an aerodynamic diameter less than or equal to a nominal two and one-half micrometers.

"PM₁₀" means particulate matter with an aerodynamic diameter less than or equal to a nominal ten micrometers.

"Person" means any individual, partnership, firm, association, municipality, public or private corporation, subdivision or agency of the state, trust, estate or any other legal entity.

"Phased work" means work completed in phases for subdivision improvements. A separate permit will be required for each phase of subdivision work. Work can not be phased for the sole purpose of reducing the size of the work to be less than one acre and not subject to the requirements of a permit.

"Political subdivision" means any public or private entity that maintains street operations within the area designated in Section 8.34.020(A). "Reasonably available control technology (RACT)" means the emission control technology determined on a case by case basis by the air quality board to be feasible in meeting the requirements of Chapters 8.34 through 8.44, taking into account energy, environment, economic impacts and other costs.

"Reclamation plan" means the plan that describes the manner and timeframe in which all disturbed surfaces will be stabilized to prevent fugitive dust generation.

"Reentrainment" means a process in which particulate matter that has been deposited in one place, is then liberated into the ambient air by vehicular travel, wind, or other causes.

"Road construction travel surface" means the surface material located at the interface of the road construction activity and the paved public right of way. The travel surface shall be constructed of a material and length to adequately dislodge mud, dirt and/or debris from the tires of motor vehicles, haul trucks and/or equipment prior to leaving the road construction area.

"Sediment control" means the measures that will be used to limit transport of sediment to off-site properties, public rights-of-way and downstream receiving waters. The objective of sediment control is to capture the soil that has been eroded before it leaves the construction site.

"Smoke" means small airborne particles resulting from incomplete combustion consisting predominantly, but not exclusively, of carbon, ash, and other combustible materials, that form a visible plume.

"Solid fuel burning device" means any fireplace, fireplace insert, wood stove, wood-burning heater, wood-fired boiler, coal-fired furnace, coal stove, or similar device burning any solid fuel used for aesthetic, cooking or space heating inside a building.

"Trackout control device" means a device that includes but is not limited to a gravel pad, grizzly, wheel wash system, road construction travel surface and/or paved area for temporary use that has restricted public access, located at the point of intersection of a construction activity and a paved road, street or parking lot to dislodge mud, dirt, and/or debris

from the tires of motor vehicles, haul trucks and/or equipment prior to leaving the work area. The device shall be the full width of all points of ingress and egress. The device shall be maintained in a condition, which will prevent trackout onto paved surfaces and public rights of way.

"Vacant lot" means a lot or property where there is no current activity but fugitive dust can be generated because the property has not been properly reclaimed or stabilized to prevent fugitive emissions.

"Vacuum sweeping" means the method of sweeping used to remove material from a paved surface that utilizes a water system and vacuum capture of material to eliminate or reduce fugitive emissions.

"Wheel wash system" means a system at the site entrance used to wash soil from motor vehicles or equipment to prevent tracking or material becoming dislodged from the vehicle or equipment onto a public right-of-way or paved parking lot.

"Wildfire" means an uncontrolled fire spreading through vegetative fuels, exposing and possibly consuming structures.

"Wildfire control management" means activities, including open burning, that are conducted to reduce the potential for serious or wild fires. (Ord. 3825 (part), 2002: Ord. 3693 (part), 2001: Ord. 3597 (part), 2000)

174-5 (Rapid City 11-02)

SMOKE ABATEMENT

Sections:

8.36.010 Restrictions on solid fuel burn-

ing devices.

8.36.020 Open burning rules.

8.36.010 Restrictions on solid fuel burning devices.

A. Inappropriate Fuels Burned in Solid Fuel Burning Device Prohibited. No person shall, at any time, burn inappropriate fuel as defined in Section 8.34.030 in any solid fuel burning device. No person shall use a fuel in a solid fuel burning device, except those that are recommended by the manufacturer, subject to any installation or operational restrictions imposed by the manufacturer.

B. Sale of New Solid Fuel Heating Devices. After July 1, 1991, no person shall sell or offer for sale, any new solid fuel heating device as defined by the United States Environmental Protection Agency in 40 CFR Part 60.530 through 60.539b, unless the solid fuel heating device has been emissions certified and labeled in accordance with those requirements. After July 1, 1991, no person shall sell or offer to sell any new solid fuel heating device that can not be certified under the aforementioned federal regulation unless the solid fuel heating device has an air to fuel ratio equal to or greater than thirty-five to one as determined by an independent testing laboratory. (Ord. 3825 (part), 2002: Ord. 3597 (part), 2000)

8.36.020 Open burning rules.

- A. Open Burning Restricted. No person shall, at any time, engage in open burning activities within the air quality control zone, except as allowed under the following conditions:
- 1. Open burning of agricultural irrigation ditches:
 - 2. Open burning for noxious weed control;
- 3. Open burning for wildfire control management;

- 4. Open burning for ecosystem management:
- 5. Open burning for fire department personnel training;
 - 6. Open burning of a fire hazard.
- 7. Open burning for the heating or cooking of food for human consumption in residential areas, city of Rapid City parks and campground areas.
- 8. Open burning for recreational purposes when such fires are confined to a fireplace or barbecue pit.
 - 9. Open burning for ceremonial purposes.

Any inappropriate fuels, as defined in Section 8.34.030, present prior to open burning will be removed to the fullest extent possible prior to ignition.

- B. Conditions for Open Burning Approval. Prior to ignition, a person requesting to open burn for the exceptions allowed under subsection A of this section must gain permission from one of the following fire control entities listed in subsections (B)(1)(a) through (c) of this section, based upon the location of the proposed burning activity. Permits are not required for activities covered under subsection (A)(7) of this section.
- 1. Zones of Jurisdiction for Gaining Permission to Open Burn.
- a. The Black Hills Forest Fire Protection District. This includes all areas outside of the Rapid City city limits that are west of Interstate 90 to the north, and west of South Highway 79 to the south. Permission will be granted by the Wildland Fire Coordinator of the South Dakota Department of Agriculture, Wildland Fire Suppression Division, or his designee.
- b. Rapid City. This includes all areas within the Rapid City city limits. Permission will be granted by the Rapid City department of fire and emergency services.
- c. All Other Portions of the Control Zone. This includes those areas served by the North Haines Volunteer Fire Department (VFD), the Box Elder VFD, the Rapid Valley VFD, except that portion west of South Highway 79, and those residents of the Black Hawk VFD who reside in that portion east of Interstate 90. Permission for these areas will be granted by the Rapid City air quality division by obtaining an open burn permit.

- 2. The following information, as outlined on the open burning form, will be provided to the appropriate fire control entity as described in subsection (B)(1) of this section.
- a. The type of burning as described in subsection A of this section;
 - b. Size of burn;
 - c. Location of the site;
 - d. Anticipated time and date of burn;
 - e. Name and phone number of contact person;
- f. Name of responsible party assuming liability for the burn;
- g. A contingency plan to be implemented in the event that control of the burn is lost.

A copy of the open burning form is available at the air quality division and at all fire departments whose territories are outside of the Black Hills Forest Fire Protection District and inside of the air quality control zone.

- C. Basis for Approval. Approval may be granted following receipt of the open burning form, and will be contingent upon the following:
- 1. Current and forecast meteorological conditions;
 - 2. Current ambient air quality data;
- 3. The volume of burning pending at the time of the request;
- 4. The information provided on the open burning form;
- 5. A site inspection, conducted at the discretion of the air quality division.

Approval may be revoked or suspended by the air quality division prior to the actual burn in order to protect public health and welfare. This determination would be based upon changing meteorological and/or ambient air conditions.

- D. State Air Quality Regulations (ARSD 74:36:06) prohibit the following open burning practices:
- 1. A person may not burn waste oils, rubber, waste tires, tarpaper, or asphalt shingles. For the purposes of this regulation, "waste oil" means any oil that has been refined from crude oil, used and contaminated by physical or chemical impurities as a result of such use;

- 2. A municipality or county governmental agency may not burn municipal solid waste unless exempted by the small town exemption in accordance with ARSD 74:27:12:25:
- 3. A person may not conduct or permit the operation of a salvage operation by open burning, except as allowed in Article 74:27;
- 4. A person may not burn railroad ties or wood treated with inorganic arsenicals, pentachlorophenol, or creosols. (Ord. 3825 (part), 2002: Ord. 3597 (part), 2000)

GENERAL AIR QUALITY PRACTICES

Section:

8.37.010	General standards for all con-
	struction projects.
8.37.020	Erosion and sediment control
	measures.
8.37.030	Reclamation of disturbed areas.
8.37.040	Stabilization of vacant lots.

8.37.010 General standards for all construction projects.

All owners, contractors, subcontractors and operators involved in construction activities must provide reasonably available control technology as described in Section 8.38.050 to prevent or minimize particulate matter from becoming airborne regardless of the size of the construction project. All construction sites must maintain a trackout control device and/or clean up material deposited on a paved surface in accordance with Section 8.39.010. (Ord. 3825 (part), 2002)

8.37.020 Erosion and sediment control measures.

All sites, including, but not limited to, construction sites, vacant lots or homes without landscaping, shall maintain erosion and sediment control measures to prevent soil from going off site to public rights of way where soil can be readily reentrained.

- 1. Erosion controls are surface treatments that stabilize soil exposed by excavation or grading. Erosion control measures, or best management practices, are variously referred to as source controls, vegetative controls or non-structural controls.
- 2. Sediment controls capture soil that has been eroded. Soil particles suspended in runoff can be filtered through a porous media or deposited by slowing the flow and allowing the natural processes of sedimentation to occur. Sediment controls, or best management practices, are built to perform this function, and are also referred to as structural controls. (Ord. 3825 (part), 2002)

8.37.030 Reclamation of disturbed areas.

Landscaping and revegetation shall be completed as soon as grading or construction has been completed to eliminate or reduce wind and/or water erosion. When landscaping and/or revegetation can not be completed immediately due to weather, the exposed areas can be temporarily stabilized and final landscaping and/or revegetation can be completed in the next planning season. A written reclamation plan may be required by the air quality division for sites where there are on going problems with vegetative and structural stabilization. (Ord. 3825 (part), 2002)

8.37.040 Stabilization of vacant lots.

Vacant lots shall be maintained and stabilized to prevent fugitive dust generation from sources including but not limited to wind and/or water erosion, trackout or erosion to pubic right-of-way, and vehicle or equipment traffic. (Ord. 3825 (part), 2002)

CONSTRUCTION PERMITS, PARKING LOT PERMITS AND COMPLIANCE PLANS

Sections:	
8.38.010	Construction permit required.
8.38.020	Parking lot permits requirements.
8.38.030	Compliance plan required.
8.38.040	Exempt activities from Chapters 8.34 through 8.44.
8.38.050	Reasonably available control technology requirements.
8.38.060	Contents of application for con- struction permit, compliance plan or amendment to a compli- ance plan.
8.38.070	Records and information available to public.
8.38.080	Application procedure for construction permits.
8.38.090	Appliance procedure for park- ing lot permits.
8.38.100	Application procedure for compliance plans.
8.38.110	Life of permits and compliance plans.
8.38.120	Operating with a compliance plan.

8.38.010 Construction permit required.

No person shall engage in any construction activity disturbing one acre or more of surface area which may cause fugitive emissions to be released into the ambient air without first obtaining a construction permit from the air quality division. The one acre of surface area is based on a cumulative area of anticipated disturbance to be completed for the entire project. (Ord. 3825 (part), 2002)

8.38.020 Parking lot permits requirements.

All owners and operators of parking and/or storage lots one acre or more in size that meet the following criteria are required to obtain a permit from the air quality division:

- A. Any paved parking lot on which deicing and traction materials are applied during adverse weather; and
- B. All unpaved parking lots or storage lots. (Ord. 3825 (part), 2002)

8.38.030 Compliance plan required.

No person shall engage in any continuous operation which may cause fugitive emissions to be released into the ambient air without first having a compliance plan approved by the air quality board.

A construction permit shall not be required for construction activity at a continuous operation activity facility if such construction activity is a part of the site's compliance plan. (Ord. 3825 (part), 2002)

8.38.040 Exempt activities from Chapters 8.34 through 8.44.

The following activities are exempt from Rapid City Municipal Code Chapters 8.34 through 8.44:

- A. Fugitive emissions from industrial sources permitted by the South Dakota Department of Environment and Natural Resources that have incorporated fugitive dust control requirements or conditions;
- B. Activities conducted at city of Rapid City or Permington County recreational facilities, such as but not limited to ball fields, bicycle racetracks or the fairgrounds;
- C. Landscape maintenance. Landscape maintenance does not include grading, trenching or any other mechanized surface disturbance activities;
 - D. Normal agricultural practices.

The use of dust control measures for these exempted activities is recommended but not required. (Ord. 3825 (part), 2002)

8.38.050 Reasonably available control technology requirements.

Any construction permit, parking lot permit, continues operation or political subdivision responsible for maintaining public roads shall provide for reasonably available control technology to prevent fugitive emissions from becoming airborne. If the reasonably available control technology selected for the site proves to be insufficient at controlling fugitive

174-9 (Rapid City 11-02)

emissions, additional measures shall be required. Such controls may include, but not be limited to the following practices:

- A. For activity involving the removal or alteration of natural or pre-existing ground cover including, but not limited to, road construction, land clearing, excavating, grading, earthmoving, dredging or demolition:
- 1. Use of water to control fugitive emissions from disturbed areas or other work activities;
 - 2. Chemical stabilization;
 - 3. Applying dust palliative;
 - 4. Minimization of area disturbed;
- 5. Reclamation of disturbed area as soon as possible:
 - 6. Vehicular speed limitation;
- 7. Routine cleaning of paved areas with a vacuum sweeper, as necessary, to remove any materials deposited through tracking or erosion that may become reentrained. Any other method of cleaning shall be submitted in writing to the air quality division for approval;
- 8. Maintain a trackout control device at all site access points to prevent tracking onto the public right-of-way or private driveways or parking lots where fugitive dust may become reentrained;
- 9. Minimization of dust from open trucks or onsite storage piles and/or;
 - 10. Install plastic fences to reduce wind erosion.
- B. For paved and unpaved roads, alleyways and storage area, construction, altering, yearly street or highway maintenance and repair of road surface:
- 1. Use of water to control fugitive emissions from disturbed areas or other work activities;
 - 2. Chemical stabilization;
 - 3. Applying dust palliative;
 - 4. Vehicular speed limitation;
- 5. Movement of materials by enclosed vehicles or covered conveyance system;
- 6. Routine cleaning of paved areas by sweeping (mechanical or vacuum) to remove materials that may become reentrained;
- 7. Water flushing (when safety is not jeopardized); and/or
- 8. Wetting ahead of open sweepers on rural roads.

- C. Paved and unpaved parking lots:
- 1. The paved parking lots shall be cleaned either by sweeping (mechanical or vacuum sweeper), water flushing (when safety is not jeopardized), or by any means possible to reduce reentrainment of deicing and traction materials; and
- 2. The unpaved parking lots shall be maintained by any means possible to reduce dust reentrainment, such as wetting down, chemical stabilization, and vehicular speed limitation. The most appropriate control measures shall be used to prevent erosion or trackout from an unpaved parking or storage lot to a paved public right-of-way where the material can be readily reentrained.
- D. For material screening, handling, storage, processing or transportation:
- 1. Installation of baghouses and other emission control and collection systems;
 - 2. Enclosed conveyance systems;
- 3. Enclosing, covering or applying dust suppressants on storage piles where practical;
- 4. Moisturizing or chemically treating the material during processing;
 - 5. Cleaning of paved areas; and/or
- 6. Movement of materials by enclosed vehicle or covered conveyance system.
 - E. For erosion and sediment control:
- 1. Soil stabilization of exposed area and stockpiles within fourteen days on areas that will remain dormant for longer than thirty days;
- 2. Installing wind screen or equivalent wind speed reduction device to control wind erosion;
 - 3. Chemical stabilization:
 - 4. Covering with a non-erodible material; and/or
- 5. Runoff control barriers, such as silt fences, and dams.
- F. Landscaping and Revegetation. Landscaping and revegetation shall be completed as soon as grading or construction has been completed. When landscaping and/or revegetation can not be completed immediately due to weather, the exposed areas can be temporarily stabilized and final landscaping and/or revegetation can be completed in the next planning season. If necessary, a written reclamation plan may be required by the air quality division. (Ord. 3825 (part), 2002)

8.38.060 Contents of application for construction permit, parking lot permit, compliance plan or any amendment to a permit or compliance plan.

All applications shall be submitted to the air quality division. The applications shall contain:

- A. Name and address of the person making the application. If the applicant is a corporation, the name and address of its registered agent.
- B. Legal description and location of the land affected, including a site map.
- C. Description of the proposed construction or proposed continuous operation activity including nature and description of equipment used.
- D. Proposed date for both commencement and termination of operation.
- E. Proposed date for both commencement and completion of reclamation plan including a detailed description of plan.
- F. Necessity for state approval and, if so, an indication of:
 - 1. If application has been made;
 - 2. When action on the application is expected;
- 3. Name, division and board or the state agency from whom approval is sought.
- G. An overall description of the nature and scope of the construction or continuous operation activity and conditions which will result in fugitive emissions.
- H. A plan of the reasonably available control technology required in Section 8.38.050 to be applied which will prevent fugitive emissions that exceed twenty percent opacity.
- I. Upon request by the air quality division the following information may be required:
- 1. A listing of all sources of particulate fugitive emissions, stating in tons per year the uncontrolled emissions to be produced;
- 2. The control technology applied or proposed to be applied and the fugitive emissions expected in tons per year after the control technology has been applied;
- 3. The percentage of efficiency of the control technology.

The plan shall identify the sources of all emissions calculations or estimates and provide documentation of the methods used to determine control efficiency.

J. Upon request by the air quality division a discussion of the economic and technical reasonableness of the proposed fugitive emission controls, including data which will assist the air quality board in determining if the control technology specified in the compliance plan will meet the requirements set forth in Chapters 8.34 through 8.44, may be required.

The air quality board shall have the authority to require the applicant to provide actual or proposed production data to the air quality division. This information shall be used by the air quality division for the purpose of processing the application, and determining if a compliance plan or compliance plan amendment will meet the requirements of Chapters 8.34 through 8.44 and for no other purposes. (Ord. 3825 (part), 2002)

8.38.070 Records and information available to public.

Any records or information obtained by the air quality division or air quality board from owners or operators of an air contaminant source or sources shall be available to the public. (Ord. 3825 (part), 2002)

8.38.080 Application procedure for construction permits.

- A. The air quality division shall have ten working days from the time a determination is made that the application is complete to either approve or reject the application and issue the construction permit. If the air quality division determines the application is complete and is in compliance with Chapters 8.34 through 8.44, a construction permit shall be issued. In the event that the application has not been approved or rejected within the ten working day period, it shall be deemed to be approved.
- B. Any change in construction which would result in an increase of fugitive emissions from the construction site shall require an amendment to the construction permit. The amendment procedure is the same as set out in subsection A of this section. The

174-11 (Rapid City

required fee for the amendment is described in Chapter 8.42.

C. The construction permit fee is as described in Chapter 8.42. The fee is payable to the city of Rapid City, and shall be collected by air quality division at the time an application is filed. (Ord. 3825 (part), 2002)

8.38.090 Application procedure for parking lot permits.

- A. The air quality division shall have ten working days from the time a determination is made that the application is complete to either approve or reject the application and issue the parking lot permit. If the air quality division determines the application is complete and is in compliance with Chapters 8.34 through 8.44, a parking lot permit shall be issued. In the event that the application has not been approved or rejected within the ten working day period, it shall be deemed to be approved.
- B. Any change in operations or maintenance of the parking lot, which would result in an increase of fugitive emissions from the site, would require an amendment to the parking lot permit. The amendment procedure is the same as set out in Section 8.3 8.080(A). The required fee for the amendment is described in Chapter 8.42.
- C. The parking lot permit fee is as described in Chapter 8.42. The fee is payable to the city of Rapid City, and shall be collected by air quality division at the time an application is filed. (Ord. 3825 (part), 2002)

8.38.100 Application procedure for compliance plans.

A. All applications for a compliance plan or amendments to a compliance plan shall be submitted to the air quality division at least fifteen working days before the regular bimonthly air quality board meeting at which it would be considered. The fifteen working day time period shall commence on the day after the date the application was submitted and shall include the day of a board meeting if such a date is a working day. During the fifteen-day period, the air quality division shall determine if the application is complete. No application shall be submitted to the air

quality board that does not have all the information required by Chapters 8.34 through 8.44. If an application is returned to the applicant as not being complete, the rejection notice shall be in writing and specifically state what information is missing or not contained in sufficient detail to meet the requirements of Chapters 8.34 through 8.44.

B. Any change in continuous operation activity which would result in an increase of fugitive emissions from that site shall require an amendment to the approved compliance plan permit.

Any amendments to a compliance plan will take effect upon approval by the air quality board. The existing compliance plan will be amended to reflect the change and will be valid through the life of the initial permit. Fees for amendment will be charged in accordance with Chapter 8.42.

- C. Once an application for a compliance plan or an amendment to a compliance plan has been submitted to the air quality board, a sixty-day review period shall commence. The air quality board must act upon the proposed plan within sixty days or such plan shall be deemed as approved. If the applicant is requested to provide additional information within a specified period of time and fails to act within such time period, the sixty-day review period shall be extended by a like number of days.
- D. The compliance plan fee is as described in Chapter 8.42. The fee is payable to the city of Rapid City, and shall be collected by the air quality division at the time an application if filed. (Ord. 3825 (part), 2002)

8.38.110 Life of permits and compliance plans.

A. Construction Permit. The construction permit shall be valid for one year. If all areas have not been reclaimed at the end of one year, the permit can be renewed for up to one additional year by submitting a written request to the air quality division prior to the expiration of the permit. For subdivision work that is to be completed in phases, a separate permit is required for each phase. Project completion is the date on which the site has been reclaimed through building construction, paving, landscaping, permanent revegetation and/or other permanent stabilization.

- B. Parking Lot Permits. The parking lot permit shall be valid for three years unless site conditions or operations change. Applications for a parking lot permit renewal shall be submitted to the air quality division sixty days prior to the expiration, and shall follow the requirements as described in Section 8.38.090.
- C. Compliance Plans. After air quality board approval of the compliance plan, a three year operating permit shall be issued by the air quality division. This operating permit allows the applicant to commence the operation thereunder. Applications for a compliance plan renewal shall be submitted to the air quality division sixty days prior to the expiration, and shall follow the requirements as described in Section 8.38.100. (Ord. 3825 (part), 2002)

8.38.120 Operating with a compliance plan.

The approved compliance plan shall become binding terms of the operation. Amendments to a compliance plan approved by the air quality board are enforceable provisions of the permit.

Compliance plans shall be updated every three years, or three years from a plan's last review by the air quality board, whichever is later. The update shall contain all changes, additions, modifications and expansions, which would result in an increase of fugitive emissions from the operation over the past three years. (Ord. 3825 (part), 2002)

174-13 (Rapid City 11-02)

STREETS, ROADS AND PARKING LOT REENTRAINMENT REQUIREMENTS

Sections:

8.39.010	Streets, roads, and parking lot
	reentrainment requirements.
8.39.020	Reasonably available control
	technology requirements.

8.39.010 Streets, roads and parking lot reentrainment requirements.

- A. All reentrainment requirements are applicable to the areas defined in Section 8.34.020(A).
- B. Any political subdivision responsible for maintaining any public road is required to have a compliance plan as described in Chapter 8.38.
- C. No person shall place any street deicing and traction materials upon any road, highway, driveway, or parking lot to which the public has general access which does not meet the following requirements:
- 1. A durability or hardness as defined in MOH of greater than six for seventy percent of the material used:
- 2. No more than three percent of the total particle material content by weight may be smaller than two hundred sieve.

For street deicing and traction materials, these criteria apply only to the material prior to the addition of salt or chemicals. Material of a lesser hardness may be used on steep roads if it is the only effective option available.

- D. Any political subdivisions responsible for maintaining any public road shall clean the center line and areas immediately adjacent to the travel lane. Cleaning shall commence under one or more of the following conditions:
- I. When it has been determined by the air quality division that the streets are sufficiently dry to commence street sweeping;
- 2. When it has been determined by the air quality division that there is a fugitive emissions problem due to street deicing and traction materials.

Street cleaning will not be required on public roads with restricted travel, or when unusual weather or other circumstances prevent it. The political subdivision shall include in its compliance plan a street cleaning plan listing priority streets and schedules. The compliance plan is as described in Chapter 8.38.

- E. Any political subdivisions maintaining any public roads shall water flush such roadways when it has been determined by the air quality division that street deicing and traction materials are causing a fugitive emissions problem. This will be conducted after street cleaning. Street water flushing is not required if it endangers public safety or if water use restrictions are in effect. The political subdivision shall include in its compliance plan a water flushing plan.
- F. All vehicles that are transporting fugitive dust emitting materials on public roads shall be covered with a tarp to reduce such emissions or must use a method that is equally effective in reducing such emissions.
- G. Any material that is deposited, other than street deicing and traction materials, on any public roadway on which vehicular travel is not restricted, that could be reentrained as fugitive emissions shall be cleaned or removed within twenty-four hours of deposition. The cleaning or removal process shall be conducted so that the minimal fugitive emissions are generated. Deposited materials shall be cleaned up by using a vacuum sweeper or other method preapproved by the air quality division. The use of a dry mechanical broom or compressed air is prohibited.
- H. Cleaning of Paved Surfaces. Deposited materials shall be cleaned up by using a vacuum sweeper or manually sweeping up materials. Sufficient water shall be used to prevent or minimize fugitive dust during sweeping activities. The use of a dry mechanical broom or compressed air to clean up deposited materials is prohibited. (Ord. 3825 (part), 2002: Ord. 3693 (part), 2001)

8.39.020 Reasonably available control technology requirements.

Any political subdivision responsible for maintaining public roads in the areas defined in Section

(Rapid City 11-02) 174-14

8.34.020(A) shall provide for reasonably available control technology to prevent fugitive emissions from becoming airborne as described in Chapter 8.38. (Ord. 3825 (part), 2002: Ord. 3693 (part), 2001)

EMISSION STANDARDS

Sections:

8.40.010

Emissions standards for construction, parking lots or continuous operation facility sites.

8.40.010 Emissions standards for construction, parking lots or continuous operation facility sites.

Facility Boundary Standard. The transportation of visible fugitive emissions off the property of a construction or continuous operation facility site for more than ten percent of the time for any one hour period will be considered as an indication that the provisions of the construction permit or compliance plan are not being complied with and shall cause a determination to be made of the source of the visible fugitive emissions and an opacity reading to be made at such sources. Visible fugitive emissions limitations specified in this paragraph shall be determined by a certified observer using Tennessee Visible Emission Evaluation Method (40 CFR 52.2220 Part A 73 Method 4), Visual Determination of Fugitive Dust Emission Crossing a Property Line, approved by EPA Federal Register V52, No. 10, January 15, 1987, page 1628.

В. Fugitive Emissions Source Standard. A fugitive emissions source shall not have a density greater than that designated as twenty percent opacity. Exceedance of this standard shall be considered a violation of the provisions of the construction permit or compliance and cause a review of the construction permit, parking lot permit or compliance plan. Fugitive emissions limitations specified in this paragraph shall be determined by a certified observer using Tennessee Visible Emission Evaluation Method 1, (40 CFR 52,2220 Part A 50, 51 Method) Visual Determination of Opacity of Emission From Nontraditional Source, approved by the U.S. EPA in Federal Register, Vol. 47, No. 235, December 7, 1982, page 54936, as amended, Federal Register Vol. 28, No. 51,

March 15, 1983, page 10834, Federal Register Vol. 50, No. 78, April 23, 1985, page 15892; or by operation of equipment approved by the air quality division that is known to produce equivalent or more accurate results.

No readings shall be made when wind velocity exceeds twenty miles per hour during, or within thirty minutes of the reading as determined by a qualified person, or by use of one or more anemometers at the site. Anemometers shall be used where practical. The property line of public or private rights-of-way through the construction or continuous operation facility site shall not be used for a measurement location. (Ord. 3825 (part), 2002: Ord. 3597 (part), 2000)

ENFORCEMENT AND APPEAL

Sections:	
8.41.010	Notice of violation—Order for corrective action included.
8.41.020	Penalties and petition to contest notice of violation
8.41.030	Air quality board appeal procedures.
8.41.040	Action after expiration of time for appeal.
8.41.050	Recovery of costs incurred.
8.41.060	Time allowed for corrective action in air quality board order.
8.41.070	Remedy not exclusive.
8.41.080	Consent agreement.
8.41.090	Voluntary compliance.

8.41.010 Notice of violation—Order for corrective action included.

The air quality division has reason to believe that a violation of any provision of Chapters 8.34 through 8.44 has occurred, the air quality division may cause written notice to be served upon the alleged violator or violators. The notice shall specify:

- A. The provision(s) of Chapters 8.34 through 8.44 alleged to be violated;
- B. The facts alleged to constitute a violation thereof.

The notice may include an order that necessary corrective action be taken within a reasonable time period.

The air quality division shall execute or issue a written notice of violation and order to any person who violates any portion of Chapters 8.34 through 8.44. (Ord. 3825 (part), 2002)

8.41.020 Penalties and petition to contest notice of violation.

Any person violating any portion of Chapters 8.34 through 8.44 shall be subject to a fine not to exceed two hundred dollars. Each calendar day a violation occurs shall be considered a separate offense. Any

person who wishes to contest a notice of violation or order requiring corrective action must request a hearing before the air quality board within fifteen days of receiving the notice of violation or it becomes final. A petition to contest a notice of violation or order requiring corrective action to the air quality board shall be heard at its next regularly scheduled meeting in which a decision on the notice of violation shall be rendered. The air quality board's decision may be appealed to the common council in accordance with Section 8.41.030 (D). (Ord. 3825 (part), 2002)

8.41.030 Air quality board appeal procedures.

- A. General Provisions.
- 1. The air quality board shall presume the notice of violation or order requiring corrective action is correct and proper.
- 2. The violator shall bear the burden of proving it is more likely than not that the notice of violation or order requiring corrective action was improperly issued.
- 3. The air quality board may modify the hearing procedure set out in 8.42.030(B) prior to the start of any hearing. All parties shall be given at least five days notice of any proposed changes and the opportunity to comment on any procedural modifications. Any party may waive the notice requirement and consent to a modified hearing procedure prior to the start of a hearing if it appears that the times allotted will not be sufficient, and the modifications grant the parties additional time for argument.
- 4. Upon receipt of a request for a hearing, the air quality division shall schedule the hearing for the next regularly scheduled meeting and inform the violator of the date and time of the hearing. The violator shall also be given a copy of the provisions governing the appeal procedure.
 - B. Hearing Procedure.
- 1. City staff shall briefly present to the air quality board the circumstances that lead to the issuance of a notice of violation or order requiring corrective action. The staff shall be allotted five minutes for their presentation.

174-17 (Rapid City 11-02)

- 2. The violator shall be allotted ten minutes to present its basis for appeal to the air quality board.
- 3. City staff shall have ten minutes to reply to the violator's arguments.
- 4. The violator shall have five minutes for rebuttal to city staff's reply.
- 5. The air quality board may direct questions to the violator or to city staff.
- 6. The chair of the air quality board, may in its discretion, allot additional time to each party for additional comment after the board members have completed questioning the parties.
 - C. Decision of the Air Quality Board.
- 1. At the completion of the hearing procedure set out in 8.42.030(B), the chair shall declare the hearing complete. The board shall then deliberate the merits of the appeal.
- 2. The chair may, in its discretion, accept additional comments from the parties.
- 3. During the deliberation process, any member of the board may make an appropriate motion regarding disposition of the appeal. If the motion is seconded, the standard practice for discussing and deciding motions shall apply.
- 4. Any motion regarding the disposition of an appeal shall require the support of a majority of the board members present for the hearing. The chair shall not vote except in the case of a tie vote.
 - D. Appeal to the Common Council.
- 1. The violator may appeal any adverse decision of the air quality board to the common council.
- 2. To initiate an appeal to the common council, the violator must file with the finance officer a written request for reconsideration of the air quality board's action within fifteen days of the air quality board's decision. The finance officer shall include the request for reconsideration on the next common council agenda and inform the violator of the date and time of the meeting.
- 3. The violator may appear before the common council and request that the decision of the air quality board be reconsidered and a hearing be set by the council.
 - 4. If the common council approves the request

for reconsideration, it shall immediately set a hearing on the reconsideration for the next regularly scheduled council meeting.

5. Failure of the applicant to appear and request reconsideration or failure to appear for the hearing on the appeal shall be deemed a waiver of the appeal and shall finalize the decision of the air quality board. (Ord. 3825 (part), 2002)

8.41.040 Action after expiration of time for appeal.

When the time for appeal to the air quality board has passed without an appeal of a notice of violation and order issued under 8.41.010 or when the time for corrective action granted by the air quality board pursuant to 8.41.060 has passed without completion of all corrective action, the air quality division may take any action it deems necessary to prevent further violations of the Chapters 8.34 through 8.44. (Ord. 3825 (part), 2002)

8.41.050 Recovery of costs incurred.

All costs and expenses incurred by the air quality division, the city attorney or other city staff in carrying out the provisions of 8.41.040 shall be billed to the property owner. If not paid in full within thirty days, the remaining amount due shall be assessed to the property where the violation occurred. (Ord. 3825 (part), 2002)

8.41.060 Time allowed for corrective action in air quality board order.

For any order issued as part of a notice or after proceedings under Chapters 8.34 through 8.44, the air quality board shall prescribe the date by which the violation shall cease and may prescribe timetables for necessary action in preventing, abating or controlling the implicated emissions or air pollution. (Ord. 3825 (part), 2002)

8.41.070 Remedy not exclusive.

Nothing in Chapters 8.34 through 8.44 shall be construed to abridge, limit or otherwise impair the right of any person to damages or other relief on ac-

count of injury to persons or property, and to maintain any action or other appropriate proceedings for such relief. (Ord. 3825 (part), 2002)

8.41.080 Consent agreement.

Nothing in Chapters 8.34 through 8.44 shall prevent the air quality division from notifying an alleged violator of violations and negotiating a consent agreement. Any consent agreement shall be approved by the air quality board. (Ord. 3825 (part), 2002)

8.41.090 Voluntary compliance.

Nothing in Chapters 8.34 through 8.44 shall prevent the air quality division from making efforts to obtain voluntary compliance through warning, conferences, or any other appropriate means. However, the air quality divisions shall not be obligated to make any such efforts and may proceed directly to available enforcement actions. (Ord. 3825 (part), 2002)

FEES

Sections:

8.42.010 Fees.

8.42.010 Fees.

Application fees for permitting services are payable to city of Rapid City and shall be collected by the air quality division at the time an application is filed. The city of Rapid City and county of Pennington County are exempt from paying fees. Fees administered by this office will be as follows:

- A. Construction permit for sites one to five acres: seventy-five dollars; for sites over five acres: one hundred dollars; one year permit renewal: twenty-five dollars;
- B. Permits for paved parking lots larger than or equal to one acre: seventy-five dollars;
- C. Permits for unpaved parking or storage lots larger than or equal to one acre: one hundred dollars;
- D. Compliance plan for continuous operations: one hundred and fifty dollars.
- E. Amendments to construction permits, parking lot permits or compliance plans: twenty five dollars.
 - F. Open burning permit: no charge.

Failure to submit the application and/or pay the permitting fee will result in a daily fine not to exceed two hundred dollars. Each day in which the application and/or payment is not received, is considered a separate offense, and separate fines will be assessed. (Ord. 3825 (part), 2002: Ord. 3693 (part), 2001: Ord. 3597 (part), 2000)

174-20

SEVERABILITY OF PROVISIONS AND APPLICATIONS

Sections:

8.44.010 Severability of provisions and

applications.

8.44.010 Severability of provisions and applications.

If a part of this chapter is invalid, all valid parts that are severable from the invalid part remain in effect. If a part of Chapters 8.34 through 8.44 is invalid in one or more of its applications, the part remains in effect in all valid applications that are severable from the invalid application. (Ord. 3825 (part), 2002: Ord. 3597 (part), 2000)

PENNINGTON COUNTY ORDINANCE NO. 12 REVISED (07/23/02)

AIR QUALITY ORDINANCE

<u>INDEX</u>

1.0	AIR QUALITY COMPLIANCE	1
1.01 1.02 1.03	Policy of County Applicability Definitions	. 1
2.0	SMOKE ABATEMENT	. 7
2.01 2.02	Restrictions on Solid Fuel Burning Devices Open Burning Rules	. 7 . 8
3.0	GENERAL AIR QUALITY PRACTICES	. 9
3.01 3.02 3.03 3.04	General Standards for All Construction Projects Erosion and Sediment Control Measures Reclamation of Disturbed Areas Stabilization of Vacant Lots	10 10
4.0	CONSTRUCTION PERMITS, PARKING LOT PERMITS AND COMPLIANCE PLANS	10
4.01 4.02 4.03 4.04 4.05 4.06 4.07 4.08 4.09 4.10 4.11 4.12	Construction permit required	10 10 11 11 12 13 14 14 15
5.0	STREETS, ROADS AND PARKING LOT REENTRAINMENT REQUIREMENTS	15
5.01 5.02	Streets, Roads and Parking Lot Reentrainment Requirements Reasonably Available Control Technology Requirements	15 16

6.0	EMISSION STANDARDS16
6.01	Emissions Standards for Construction, Parking Lots or Continuous Operation Fac Sites
7.0 EN	FORCEMENT AND APPEAL17
7.01 7.02 7.03 7.04 7.05 7.06 7.07 7.08 7.09	Notice of Violation - Order for Corrective Action Included
8.0	FEES
8.01	Fees
9.0	SEVERABILITY OF PROVISIONS AND APPLICATIONS 20
9.01	Severability of Provisions and Applications

 $\left(\cdot \right)$

.

.

PENNINGTON COUNTY ORDINANCE NO. 12

Be it ordained by the Board of County Commissioners of Pennington County, South Dakota:

1.0 AIR QUALITY COMPLIANCE

1.01 Policy of County: In order to maintain a compliance status with the United State's Environmental Protection Agency's National Ambient Air Quality Standards and to prevent adverse health effects that result from fugitive emissions and smoke from wood burning and open burning, it is hereby declared to be the policy of Pennington County, South Dakota to achieve and maintain the PM10 and PM2.5 National Ambient Air Quality Standards by controlling fugitive emissions, open burning and wood burning so as to protect the health and welfare of all the people who inhabit the county; to limit environmental damage to plant and animal life within the county; and to promote commercial and industrial development while limiting environmental degradation; and to educate the residents of the county on air quality issues. This policy is to be achieved and maintained through the development and implementation of programs of education, air pollution prevention, abatement and control. It is the purpose of this ordinance to provide for a program of fugitive emissions control by applying reasonable available control technology and solid fuel smoke abatement.

1.02 Applicability: This ordinance pertaining to air quality compliance to control particulate matter shall apply to:

- 1. The geographical portion of Pennington County, South Dakota, that encompasses the northwest corner of Section 15, Township 2N, Range 6E to the northeast corner of Section 14, Township 2N, Range 8E, to the southeast corner of Section 35, Township 1N, Range 8E to the southwest corner of Section 34, Township 1N, Range 6E, to the northwest corner of Section 15, Township 2N, Range 6E and those portions of Sections 10, 11 and 12 of Township 2N, Range 6E, Sections 7, 8, 9, 10, 11 and 12 of Township 2N, Range 7E, Sections 7, 8, 9, 10 and 11 of Township 2N, Range 8E lying within Pennington County and subject to the jurisdiction of the Board of Commissioners of Pennington County, South Dakota excluding that portion located within the city limits of the City of Rapid City;
- 2. Smoke from solid burning devices and open burning;
- 3. Construction permits;
- 4. Parking lot permits (paved parking lots or graveled lots);
- 5. Compliance plans for continuous operations.

This ordinance applies to the sources listed above located in the area defined in Section 1.02 (1).

1.03 Definitions.

- 1. Air Quality Board: There is created an Air Quality Board consisting of seven voting members and three ex-officio members.
 - a. The composition and further requirements of the seven voting members are as follows:
 - 1. Two members representing industry,
 - 2. One member representing the engineering profession (member shall have graduated from an accredited college or university with an engineering degree),

- 3. One member representing environmental interests (member shall have an interest and knowledge in environmental issues, preferably air quality issues).
- 4. One member representing homeowners (member shall own a home in the regulated area).
- 5. One member representing the business community (member shall be associated with a business in the regulated area),
- 6. One member at large (member shall be selected at large by the county commission);

Six of the voting members of the Air Quality Board shall be appointed by the Mayor of Rapid City and confirmed by the Rapid City Council for a term of three years on a staggered term basis. One member at large will be appointed by the Pennington County Commission for a term of three years. The current Board shall continue until their respective terms are up and shall be replaced by application and appointment;

All voting members shall be residents of the regulated area as defined in Section 8.34.020 of the Rapid City Municipal Code or the area as regulated in Section 1.02 of Pennington County Ordinance No. 12, with the exception of the two industry members, and shall not derive a majority of their income, either directly or indirectly, from a person who is subject to regulation by Pennington County Ordinance No. 12. For purposes of this section, a person who is subject to regulation by this ordinance does not include one who is regulated solely for a parking lot, open burning, or a solid fuel burning device. Applicants for the above positions, except for the industry representative, shall submit a signed statement that they do not derive a majority of their income from a person who is subject to regulation by this ordinance. Any further documentation which the Rapid City Council or Pennington County Commission may require concerning the applicant's finances are to be considered confidential and shall not be made available to anyone other than the Rapid City Council or Pennington County Commission.

- b. The composition and professional associations of the three ex officio members are as follows:
 - 1. One member representing state government (Secretary of the Department of Environment and Natural Resources, or designee),
 - 2. One member representing the city of Rapid City, South Dakota (Mayor of Rapid City or designee),
 - 3. One member representing the Pennington County Commission (Chairman of Board or designee);

The duties of the Air Quality Board shall be to review and approve compliance plans, serve as an appeal board, act on enforcement action initiated by the Air Quality Division, and make recommendations to the Pennington County Commission and Rapid City Council on policies related to the air quality of Pennington County and Rapid City. The purpose and goal of the decisions made and actions taken by the Air Quality Board shall be to protect and serve the public interest.

2. Air Quality Control Zone: That area as defined in Section 1.02(1).

- 3. Air Quality Division: There is hearby created the Rapid City Air Quality Division located in the Rapid City Planning and Zoning Office. The Air Quality Division shall be responsible for the administration and enforcement of Rapid City Municipal Code Chapters 8.34 through 8.44 and Pennington County Ordinance No. 12.
- 4. Ambient Air: That portion of the atmosphere outside of buildings to which the general public has access.
- 5. Best Management Practices. A storm water technique, measure or structural control that is used for a given set of conditions to manage the quantity and improve the quality of storm water runoff in the most cost-effective manner.
- 6. Burning Season: That period of time from November 1st through March 31st in the following year.
- 7. Civil Action: In addition to the penalties set forth in this ordinance for a smoke abatement violation, the Air Quality Board may bring civil action for appropriate relief including a temporary or permanent injunction to enforce compliance with the provisions of this ordinance.
- 8. Commission: The Pennington County Commission.
- 9. Compliance Plan: The plan prepared for the control and prevention of fugitive emissions from continuous operation activities.
- 10. Construction Activity: Any temporary activity which involves the removal or alteration of the natural or pre-existing cover of one acre or more of land. The one acre of surface area is based on a cumulative area of anticipated disturbance to be completed for the entire project. Construction activity shall include but not be limited to stripping of topsoil, drilling, blasting, excavation, dredging, ditching, grading, street maintenance and repair, road construction or earth moving. Construction activity is generally completed within one year.
- 11. Continuous Operation Activity: Any activity which may cause particulate fugitive emissions to be released into the ambient air and which is conducted on an ongoing basis in the same locality including but not limited to, street deicing and traction material activities, loading and unloading of material that may cause fugitive emissions and for a site with ongoing soil fill operations.
- 12. Control Measure: A technique, practice or procedure used to prevent or minimize the generation, emission, entrainment, suspension, and/or airborne transport of fugitive dust.
- 13. Corrective Action: Actions required by the Air Quality Division or Air Quality Board to correct violations of this ordinance.
- 14. Council: Rapid City Council.
- 15. Disturbed Area: A property where the natural or pre-existing cover has been disturbed but not property reclaimed or stabilized to prevent fugitive emissions.

- 16. Ecosystem Management: Those activities employed to maintain or enhance the floral or fauna habitat, or to reduce accumulated natural fuels in an area, and supervised by a local, state or federal land/wildlife management agency.
- 17. Entry on Property: Any duly authorized officer, employee or representative of any city or county agency responsible for enforcing this ordinance, after obtaining an escort and complying with safety regulations, may enter and inspect that part of any property, premises or place in which such officer, employer, or representative has reasonable grounds to believe is a source of air pollution or in which such officer, employee or representative has reasonable grounds to believe that the provisions of this ordinance are not being followed. The entry and inspection may be conducted at any reasonable time, without prior notice, for the purpose of investigating said pollution or of ascertaining the state of compliance with the ordinance. No person shall refuse entry or access to any authorized person who requests entry for the purpose of such an investigation, and who presents appropriate credentials, nor shall any person obstruct, hamper or interfere with any such investigation.
- 18. Erosion Control: The measures that will be used to limit erosion of soil from disturbed areas at a construction site. The purpose of erosion control is to limit the amount and rate of erosion occurring on disturbed areas.
- 19. Fire Hazard: Any thing or act, including buildings or flammable materials, which increases or could cause an increase of the hazard or menace of fire to a greater degree than that customarily recognized as normal by persons in the general public.
- 20. Fire Department Personnel Training: Activities designed for the purpose of training fire department personnel and conducted by a fire department.
- 21. Fuel: Solid matter burned in a solid fuel burning device or under the conditions of open burning that is limited to the following: untreated dry wood and lumber, coal and products manufactured for the sole purpose as a fuel. "Untreated wood or lumber" means wood in its natural state that has not been chemically soaked or treated.
- 22. Fugitive Emissions: Those particulate emissions which do not pass through a stack, chimney, vent, or other functionally equivalent opening. In the event that any of the particulate emissions included by this definition are regulated by the state of South Dakota, the stricter and more extensive requirements for control of such emissions shall be enforced over the less restrictive requirements. Particulate emissions from rock crushers for which a permit to operate has been issued are excluded from this definition.
- 23. Gravel Pad: A layer of washed gravel, rock or crushed rock which is at least two inches or larger in diameter, located at the interface of the construction site and a paved surface. The gravel pad shall be an adequate length to dislodge mud, dirt and/or debris from the tires of motor vehicles, haul trucks and/or equipment prior to leaving the work area.
- 24. Grizzly: A device, such as rails, pipes or grates, used to dislodge mud, dirt, and/or debris from the tires and undercarriage of motor vehicles and/or haul trucks prior to leaving the work site.

- 25. Inappropriate Fuel for Open Burning: Includes, but is not limited to: leaf piles, grass clippings, green plants, refuse, paper, rubbish, books, magazines, fiberboard, packaging, rags, fabrics, building materials animal waste, liquid gelatinous hydrocarbons, tar, paints and solvents, chemically soaked or treated wood, plastic or rubber, the materials specified in Section 2.02(4), or other materials not listed in the definition of fuel in Section 1.03(16).
- 26. Inappropriate Fuel for Solid Fuel Burning Devices: Includes, but is not limited to: leaves, grass clippings, pine needles, green plants, refuse, paper, rubbish, books, magazines, fiberboard, packaging, rags, fabrics, building materials, animal waste, liquid or gelatinous hydrocarbons, tar, paints and solvents, chemically soaked or treated wood, plastic or rubber, the materials specified in Section 2.02(4), or other materials not listed in the definition of fuel listed in Section 1.03(16).
- 27. Manual Sweeping: The use of a hand broom and shovel or bobcat for clean up of soil deposited on a paved surface. This method shall be used only if the area of impact is small or as a pre-cleaning for another clean up method.
- 28. Mechanical Sweeping: The sweeping method used to remove material from a paved surface utilizing a water system and mechanical capture of material to eliminate or reduce fugitive emissions.
- 29. National Ambient Air Quality Standards (for particulates): The national primary and secondary ambient air standards for particulate matter as described in the Code of Federal Regulations (CFR), Title 40, Volume 2, Part 50 (July 1, 1997); specifically:
 - a. PM2.5: The annual primary and secondary PM2.5 standards are met when the annual arithmetic mean concentration, as determined in accordance with 40 CFR, Part 50, Appendix N (July 1, 1997) is less than or equal to 15.0 micrograms per cubic meter (μg/m3). The 24-hour primary and secondary PM2.5 standards are met when the 98th percentile 24-hour concentration, as determined in accordance with 40 CFR, Part 50, Appendix N (July 1, 1997), is less than or equal to 65 μg/m3.
 - b. PM10: The annual primary and secondary PM10 standards are met when the annual arithmetic mean concentration, as determined in accordance with 40 CFR, Part 50, Appendix K (July 1, 1997) is less than or equal to 50 μg/m3. The 24-hour primary and secondary PM10 standards are attained when the expected number of days per calendar year with the 24-hour average concentration above 150 μg/m3, as determined in accordance with 40 CFR, Part 50, Appendix N (July 1, 1997), is less than or equal to one.
- 30. Normal Agricultural Practices. All activities conducted by the owner or lessee at a site for the production of crops and/or nursery plants.
- 31. Noxious Weed: Undesirable vegetation that is characterized by profuse seed production and/or an ability to spread through rapid growth, making it difficult to control or eradicate through normal management operations.
- 32. Opacity: The degree to which fugitive emissions reduce the transmission of a light source.

- 33. Open Burning Permit: Permit that must be obtained from the Air Quality Division and completed by any person seeking approval to conduct open burning. The permit provides relevant information regarding a planned open burning activity. Depending on the location of the open burn, a permit may be required by the South Dakota Department of Agriculture, Wildland Fire Suppression Division or Rapid City Department of Fire and Emergency Services.
- 34. Parking Lot: Any paved parking lot, one acre or more in size, to which deicing and/or traction materials are applied during adverse weather and any unpaved parking or storage lot, one acre or more in size.
- 35. Phased Work: Work completed in phases for subdivision improvements. A separate permit will be required for each phase of subdivision work. Work can not be phased for the sole purpose of reducing the size of the work to be less than one acre and not subject to the requirements of a permit.
- 36. PM2.5: Particulate matter with an aerodynamic diameter less than or equal to a nominal two and one-half micrometers.
- 37. PM10: Particulate matter with an aerodynamic diameter less than or equal to a nominal ten micrometers.
- 38. Person: Any individual, partnership, firm, association, municipality, public or private corporation, subdivision or agency of the state, trust, estate or any other legal entity.
- 39. Political Subdivision: Any public or private entity that maintains street operations within the area designated in Section 1.02(1).
- 40. Project completion: All surface areas have been reclaimed by building construction, paving, gravel, landscaping and/or permanent revegetation to prevent fugitive dust generation.
- 41. Reasonably Available Control Technology (RACT): The emission control technology determined on a case by case basis by the Air Quality Board to be feasible in meeting the requirements of this ordinance, taking into account energy, the environment, economic impacts and other costs.
- 42. Reclamation Plan: The plan that describes the manner and timeframe in which all disturbed surfaces will be stabilized to prevent fugitive dust generation.
- 43. Reentrainment: A process in which particulate matter that has been deposited in one place, is then liberated into the ambient air by vehicular travel, wind, or other causes.
- 44. Road Construction Travel Surface: The surface material located at the interface of the road construction activity and the paved public right of way. The travel surface shall be constructed of a material and length to adequately dislodge mud, dirt and/or debris from the tires of motor vehicles, haul trucks and/or equipment prior to leaving the road construction area.

- 45. Sediment Control: The measures that will be used to limit transport of sediment to off-site properties, public rights of way and downstream receiving waters. The objective of sediment control is to capture the soil that has been eroded before it leaves the construction site.
- 46. Smoke: Small airborne particles resulting from incomplete combustion consisting predominantly, but not exclusively, of carbon, ash, and other combustible materials, that form a visible plume.
- 47. Solid Fuel Burning Device: Any fireplace, fireplace insert, wood stove, wood-burning heater, wood-fired boiler, coal-fired furnace, coal stove, or similar device burning any solid fuel used for aesthetic, cooking or space heating inside a building.
- 48. Trackout Control Device: A device that includes but is not limited to a gravel pad, grizzly, wheel wash system, road construction travel surface and/or paved area for temporary use that has restricted public access, located at the point of intersection of a construction activity and a paved road, street or parking lot to dislodge mud, dirt, and/or debris from the tires of motor vehicles, haul trucks and/or equipment prior to leaving the work area. The device shall be the full width of all points of ingress and egress. The device shall be maintained in a condition, which will prevent trackout onto paved surfaces and public rights of way.
- 49. Vacant Lot: A lot or property where there is no current activity but fugitive dust can be generated because the property has not been properly reclaimed or stabilized to prevent fugitive emissions.
- 50. Vacuum Sweeping: The method of sweeping used to remove material from a paved surface that utilizes a water system and vacuum capture of material to eliminate or reduce fugitive emissions.
- 51. Wheel Wash System: A system at the site entrance used to wash soil from motor vehicles or equipment to prevent tracking or material becoming dislodged from the vehicle or equipment onto a public right of way or paved parking lot.
- 52. Wildfire: An uncontrolled fire spreading through vegetative fuels, exposing and possibly consuming structures.
- 53. Wildfire Control Management: Activities, including open burning, that are conducted to reduce the potential for serious or wild fires.

2.0 SMOKE ABATEMENT

2.01 Restrictions on Solid Fuel Burning Devices

- Inappropriate Fuels Burned in Solid Fuel Burning Device Prohibited: No person shall, at any time, burn inappropriate fuel as defined in this ordinance in any solid fuel burning device. No person shall use a fuel in a solid fuel burning device, except those that are recommended by the manufacturer, subject to any installation or operational restrictions imposed by the manufacturer.
- Sale of New Solid Fuel Heating Devices: After July 1, 1991, no person shall sell or offer for sale, any new solid fuel heating device as defined by the United States Environmental Protection Agency in 40 CFR Part 60.530 through 60.539b, unless

the solid fuel heating device has been emissions certified and labeled in accordance with those requirements. After July 1, 1991, no person shall sell or offer to sell any new solid fuel heating device that can not be certified under the aforementioned federal regulation unless the solid fuel heating device has an air to fuel ratio equal to or greater than 35 to 1 as determined by an independent testing laboratory.

2.02 Open Burning Rules:

- Open Burning Restricted: No person shall, at any time, engage in open burning activities within the Air Quality Control Zone, except as allowed under the following conditions:
 - a. Open burning of agricultural irrigation ditches;
 - b. Open burning for noxious weed control;
 - c. Open burning for wildfire control management;
 - d. Open burning for ecosystem management;
 - e. Open burning for fire department personnel training;
 - f. Open burning of a fire hazard.
 - g. Open burning for the heating or cooking of food for human consumption in residential areas, City of Rapid City parks and campground areas.
 - h. Open burning for recreational purposes when such fires are confined to a fireplace or barbecue pit.
 - i. Open burning for ceremonial purposes.

Any inappropriate fuels, as defined in Section 1.03(16 18) present prior to open burning will be removed to the fullest extent possible prior to ignition.

- 2. Conditions for Open Burning Approval: Prior to ignition, a person requesting to open burn for the exceptions allowed under Section 2.02(1) must gain permission from one of the following fire control entities listed below, based upon the location of the proposed burning activity. Permits are not required for activities covered under subsection (1)(g) of this section.
 - a. Zones of Jurisdiction for Gaining Permission to Open Burn:
 - The Black Hills Forest Fire Protection District: This includes all areas outside of the Rapid City city limits that are west of Interstate 90 to the north, and west of South Highway 79 to the south. Permission will be granted by the Wildland Fire Coordinator of the South Dakota Department of Agriculture, Wildland Fire Suppression Division, or his designee.
 - 2. Rapid City: This includes all areas within the Rapid City city limits. Permission will be granted by the Rapid City Department of Fire and Emergency Services.
 - 3. All other portions of the Control Zone: This includes those areas served by the North Haines Volunteer Fire Department (VFD), the Box Elder VFD, the Rapid Valley VFD, except that portion west of South Highway 79, and those residents of the Black Hawk VFD who reside in that portion east of Interstate 90. Permission for these areas will be granted by the Air Quality Division in Rapid City by obtaining an open burning permit.

- b. The following information, as outlined on the open burning permit, will be provided to the appropriate fire control entity as described in Section 2.02(2)(A):
 - 1. The type of burning as described in Section 2.02(1);
 - 2. Size of burn;
 - 3. Location of the site:
 - 4. Anticipated time and date of burn;
 - 5. Name and phone number of contact person;
 - 6. Name of responsible party assuming liability for the burn;
 - 7. A contingency plan to be implemented in the event that control of the burn is lost.

A copy of the open burning permit is available at the Air Quality Division and at all fire departments whose territories are outside of the Black Hills Forest Fire Protection District and inside of the Air Quality Control Zone.

- 3. Basis for Approval: Approval may be granted following receipt of the open burning permit, and will be contingent upon the following:
 - a. Current and forecast meteorological conditions;
 - b. Current ambient air quality data;
 - c. The volume of burning pending at the time of the request;
 - d. The information provided on the open burning permit;
 - e. A site inspection, conducted at the discretion of the Air Quality Division.

Approval may be revoked or suspended by the Air Quality Division prior to the actual burn in order to protect public health and welfare. This determination would be based upon changing meteorological and/or ambient air conditions.

- 4. State Air Quality Regulations (Administrative Rules of South Dakota 74:36:06) prohibit the following open burning practices:
 - a. A person may not burn waste oils, rubber, waste tires, tarpaper, or asphalt shingles. For the purposes of this regulation, waste oil means any oil that has been refined from crude oil, used and contaminated by physical or chemical impurities as a result of such use;
 - b. A municipality or county governmental agency may not burn municipal solid waste unless exempted by the small town exemption in accordance with Administrative Rules of South Dakota 74:27:12:25:
 - A person may not conduct or permit the operation of a salvage operation by open burning, except as allowed in Administrative Rules of South Dakota 74:27;
 - d. A person may not burn railroad ties or wood treated with inorganic arsenicals, pentachlorophenol, or creosols.

3.0 GENERAL AIR QUALITY PRACTICES

3.01 General Standards for All Construction Projects: All owners, contractors, subcontractors and operators involved in construction activities must provide reasonably available control technology as described in Section 4.05 to prevent or minimize particulate matter from becoming airborne regardless of the size of the construction

project. All construction sites must maintain a trackout control device and/or clean up material deposited on a paved surface in accordance with Section 5.01.

- 3.02 Erosion and Sediment Control Measures: All sites, including but not limited to, construction sites, vacant lots or homes without landscaping, shall maintain erosion and sediment control measures to prevent soil from going off site to public rights of way where soil can be readily reentrained.
 - 1. Erosion controls are surface treatments that stabilize soil exposed by excavation or grading. Erosion control measures, or best management practices, are variously referred to as source controls, vegetative controls or non-structural controls.
 - 2. Sediment controls capture soil that has been eroded. Soil particles suspended in runoff can be filtered through a porous media or deposited by slowing the flow and allowing the natural processes of sedimentation to occur. Sediment controls, or best management practices, are built to perform this function, and are also referred to as structural controls.
- 3.03 Reclamation of Disturbed Areas: Landscaping and revegetation shall be completed as soon as grading or construction has been completed to eliminate or reduce wind and/or water erosion. When landscaping and/or revegetation can not be completed immediately due to weather, the exposed areas can be temporarily stabilized and final landscaping and/or revegetation can be completed in the next planning season. A written reclamation plan may be required by the Air Quality Division for sites where there are on going problems with vegetative and structural stabilization.
- **3.04 Stabilization of Vacant Lots:** Vacant lots shall be maintained and stabilized to prevent fugitive dust generation from sources including but not limited to wind and/or water erosion, trackout or erosion to pubic right of way, and vehicle or equipment traffic.
- 4.0 CONSTRUCTION PERMITS, PARKING LOT PERMITS AND COMPLIANCE PLANS:
- 4.01 Construction permit required: No person shall engage in any construction activity disturbing one acre or more of surface area which may cause fugitive emissions to be released into the ambient air without first obtaining a construction permit from the Air Quality Division. The one acre of surface area is based on a cumulative area of anticipated disturbance to be completed for the entire project.
- **4.02** Parking Lot Permits Requirements: All owners and operators of parking and/or storage lots one acre or more in size that meet the following criteria are required to obtain a permit from the Air Quality Division:
 - 1. Any paved parking lot on which deicing and traction materials are applied during adverse weather; and.
 - 2. All unpaved parking lots or storage lots.
- 4.03 Compliance Plan Required: No person shall engage in any continuous operation which may cause fugitive emissions to be released into the ambient air without first having a compliance plan approved by the Air Quality Board.

A construction permit shall not be required for construction activity at a continuous operation activity facility if such construction activity is a part of the site's compliance plan.

4.04 The following activities are exempt from this ordinance:

- 1. Fugitive emissions from industrial sources permitted by the South Dakota Department of Environment and Natural Resources that have incorporated fugitive dust control requirements or conditions.
- 2. Activities conducted at City of Rapid City or Pennington County recreational facilities, such as but not limited to ball fields, bicycle racetracks or the fairgrounds.
- 3. Landscape maintenance. Landscape maintenance does not include grading, trenching or any other mechanized surface disturbance activities.
- 4. Normal agricultural practices.

The use of dust control measures for these exempted activities is recommended but not required.

- 4.05 Reasonably available control technology requirements. Any construction permit, parking lot permit, continuous operation or political subdivision responsible for maintaining public roads shall provide for reasonably available control technology to prevent fugitive emissions from becoming airborne. If the reasonably available control technology selected for the site proves to be insufficient at controlling fugitive emissions, additional measures shall be required. Such controls may include, but not be limited to the following practices:
 - 1. For activity involving the removal or alteration of natural or pre-existing ground cover including, but not limited to road construction, land clearing, excavating, grading, earthmoving, dredging or demolition:
 - a. Use of water to control fugitive emissions from disturbed areas or other work activities:
 - b. Chemical stabilization;
 - c. Applying dust palliative;
 - d. Minimization of area disturbed;
 - e. Reclamation of disturbed area as soon as possible;
 - f. Vehicular speed limitation;
 - g. Routine cleaning of paved areas, with a vacuum sweeper, as necessary to remove any materials deposited through tracking or erosion that may become reentrained. Any other method of cleaning shall be submitted in writing to the Air Quality Division for approval;
 - Maintain a trackout control device at site access points to prevent tracking onto the public right of way or private driveways or parking lots where fugitive dust may become reentrained;
 - i. Minimization of dust from open trucks or onsite storage piles; and/or
 - j. Installation of plastic fences to reduce wind erosion.
 - 2. For paved and unpaved roads, alleyways and storage areas, construction, altering, yearly street or highway maintenance and repair of road surface:
 - Use of water to control fugitive emissions from disturbed areas or other work activities;
 - b. Chemical stabilization;
 - c. Applying dust palliative;
 - d. Vehicular speed limitation;
 - e. Movement of materials by enclosed vehicles or covered conveyance system;

- f. Routine cleaning of paved areas by sweeping (mechanical or vacuum) to remove materials that may become reentrained;
- g. Water flushing (when safety is not jeopardized); and/or
- h. Wetting ahead of open sweepers on rural roads.
- 3. Paved parking lots and unpaved parking or storage lots:
 - a. The paved parking lots shall be cleaned either by sweeping (mechanical or vacuum sweeper), water flushing (when safety is not jeopardized), or by any means possible to reduce reentrainment of deicing and traction materials;
 - b. The unpaved parking lots shall be maintained by any means possible to reduce dust reentrainment, such as wetting down, chemical stabilization, and vehicular speed limitation. The most appropriate control measures shall be used to prevent erosion or trackout from an unpaved parking or storage lot to a paved public right of way where the material can be readily reentrained.
- 4. For material screening, handling, storage, processing or transportation:
 - a. Installation of baghouses and other emission control and collection systems;
 - b. Enclosed conveyance systems;
 - c. Enclosing, covering, or applying dust suppressants on storage piles where practical;
 - d. Moisturizing or chemically treating the material during processing;
 - e. Cleaning of paved areas; and/or
 - f. Movement of materials by enclosed vehicle or covered conveyance system.
- For erosion and sediment control:
 - a. Soil stabilization of exposed area and stockpiles within fourteen (14) days on areas that will remain dormant for longer than thirty (30) days;
 - b. Installing wind screen or equivalent wind speed reduction device to control wind erosion:
 - c. Chemical stabilization;
 - d. Covering with a nonerodible material and/or;
 - e. Runoff control barriers, such as silt fences, and dams.
- 6. Landscaping and Revegetation: Landscaping and revegetation shall be completed as soon as grading or construction has been completed. When landscaping and/or revegetation can not be completed immediately due to weather, the exposed areas can be temporarily stabilized and final landscaping and/or revegetation can be completed in the next planning season. If necessary, a written reclamation plan may be required by the Air Quality Division.
- 4.06 Contents of application for construction permit, parking lot permit, compliance plan or any amendment to a permit or compliance plan. All applications shall be submitted to the Air Quality Division. The applications shall contain:
 - Name and address of the person making the application. If the applicant is a corporation, the name and address of its registered agent.
 - 2. Legal description and location of the land affected, including a site map.

- 3. Description of the proposed construction or proposed continuous operation activity including nature and description of equipment used.
- 4. Proposed date for both commencement and termination of operation.
- 5. Proposed date for both commencement and completion of reclamation plan including a detailed description of plan.
- 6. Necessity for state approval and, if so, an indication of:
 - a. If application has been made;
 - b. When action on the application is expected;
 - c. Name, division and board or the state agency from which approval is sought.
- 7. An overall description of the nature and scope of the construction or continuous operation activity and conditions which will result in fugitive emissions.
- 8. A plan of the Reasonably Available Control Technology required in Section 4.05 to be applied which will prevent fugitive emissions that exceed 20% opacity.
- 9. Upon request by the Air Quality Division the following information may be required:
 - a. A listing of all sources of particulate fugitive emissions, stating in tons per year the uncontrolled emissions to be produced;
 - b. The control technology applied or proposed to be applied and the fugitive emissions expected in tons per year after the control technology has been applied;
 - The percentage of efficiency of the control technology.

The plan shall identify the sources of all emissions calculations or estimates and provide documentation of the methods used to determine control efficiency.

10. Upon request by the Air Quality Division a discussion of the economic and technical reasonableness of the proposed fugitive emission controls, including data which will assist the Air Quality Board in determining if the control technology specified in the compliance plan will meet the requirements set forth in this ordinance, may be required.

The Air Quality Board shall have the authority to require the applicant to provide actual or proposed production data to the Air Quality Division. This information shall be used by the Air Quality Division for the purpose of processing the application, and determining if a compliance plan or compliance plan amendment will meet the requirements of this ordinance and for no other purposes.

4.07 Records and Information Available to Public: Any records or information obtained by the Air Quality Division or Air Quality Board from owners or operators of an air contaminant source or sources shall be available to the public.

4.08 Application procedure for construction permits.

- 1. The Air Quality Division shall have ten working days from the time a determination is made that the application is complete to either approve or reject the application and issue the construction permit. If the Air Quality Division determines the application is complete and is in compliance with the ordinance, a construction permit shall be issued. In the event that the application has not been approved or rejected within the ten working day period, it shall be deemed to be approved.
- 2. Any change in construction which would result in an increase of fugitive emissions from the construction site shall require an amendment to the construction permit. The amendment procedure is the same as set out in subsection 1 of this section. The required fee for the amendment is described in Section 8.0.

3. The construction permit fee is as described in Section 8.0. The fee is payable to the city of Rapid City, and shall be collected by Air Quality Division at the time an application is filed.

4.09 Application Procedure for Parking Lot Permits:

- 1. The Air Quality Division shall have (10) working days from the time a determination is made that the application is complete to either approve or reject the application and issue the parking lot permit. If the Air Quality Division determines the application is complete and is in compliance with the ordinance, a parking lot permit shall be issued. In the event that the application has not been approved or rejected within the (10) working day period, it shall be deemed to be approved.
- 2. Any change in operations or maintenance of the parking lot, which would result in an increase of fugitive emissions from the site, would require an amendment to the parking lot permit. The amendment procedure is the same as set out in Section 4.09(1). The required fee for the amendment is described in Section 8.0.
- 3. The parking lot permit fee is as described in Section 8.0. The fee is payable to the City of Rapid City, and shall be collected by Air Quality Division at the time an application is filed.

4.10 Application procedure for compliance plans.

- 1. All applications for a compliance plan or amendments to a compliance plan shall be submitted to the Air Quality Division at least fifteen working days before the regular bimonthly Air Quality Board meeting at which it would be considered. The fifteen working day time period shall commence on the day after the date the application was submitted and shall include the day of a board meeting if such a date is a working day. During the fifteen-day period, the Air Quality Division shall determine if the application is complete. No application shall be submitted to the Air Quality Board that does not have all the information required by this ordinance. If an application is returned to the applicant as not being complete, the rejection notice shall be in writing and specifically state what information is missing or not contained in sufficient detail to meet the requirements of this ordinance.
- 2. Any change in continuous operation activity which would result in an increase of fugitive emissions from that site shall require an amendment to the approved compliance plan permit.

Any amendments to a compliance plan will take effect upon approval by the Air Quality Board. The existing compliance plan will be amended to reflect the change and will be valid through the life of the initial permit. Fees for amendment will be charged in accordance with Section 8.0.

- Once an application for a compliance plan or an amendment to a compliance plan has been submitted to the Air Quality Division, a sixty-day review period shall commence. The Air Quality Board must approve the proposed plan within sixty days or such plan shall be deemed as approved. If the applicant is requested to provide additional information within a specified period of time and fails to act within such time period, the sixty-day review period shall be extended by a like number of days.
- 4. The compliance plan fee is as described in Section 8.0. The fee is payable to the city of Rapid City, and shall be collected by the Air Quality Division at the time an application is filed.

4.11 Life of Permits and Compliance Plans:

- 1. Construction permit: The construction permit shall be valid for one year. If all areas have not been reclaimed at the end of one year, the permit can be renewed for up to one additional year by submitting a written request to the Air Quality Division prior to the expiration of the permit. For subdivision work that is to be completed in phases, a separate permit is required for each phase. Project completion is the date on which the site has been reclaimed through building construction, paving, landscaping, permanent revegetation and/or other permanent stabilization.
- 2. Parking Lot Permits: The parking lot permit shall be valid for three years unless site conditions or operations change. Applications for a parking lot permit renewal shall be submitted to the Air Quality Division sixty (60) days prior to the expiration, and shall follow the requirements as described in Section 4.09.
- 3. Compliance Plans: After Air Quality Board approval of the compliance plan, a three (3) year operating permit shall be issued by the Air Quality Division. This operating permit allows the applicant to commence the operation thereunder. Applications for a compliance plan renewal shall be submitted to the Air Quality Division sixty (60) days prior to the expiration, and shall follow the requirements as described in Section 4.10.
- **4.12 Operating with a Compliance Plan:** The approved compliance plan shall become binding terms of the operation. Amendments to a compliance plan approved by the Air Quality Board are enforceable provisions of the permit.

Compliance plans shall be updated every three years, or three years from a plan's last review by the Air Quality Board, whichever is later. The update shall contain all changes, additions, modifications, and expansions which would result in an increase of fugitive emissions from the operation over the past three (3) years.

5.0 STREETS, ROADS AND PARKING LOT REENTRAINMENT REQUIREMENTS

5.01 Streets, Roads and Parking Lot Reentrainment Requirements.

- 1. All reentrainment requirements are applicable to the areas defined in Section 1.02(1).
- 2. Any political subdivision responsible for maintaining any public road is required to have a compliance plan as described in Section 3.0.
- 3. No person shall place any street deicing and traction materials upon any road, highway, driveway, or parking lot to which the public has general access which does not meet the following requirements:
 - a. A durability or hardness as defined in Mohs scale of greater than 6 for 70% of the material used;
 - b. No more than 3% of the total particle material content by weight may be smaller than 200 sieve.

For street deicing and traction materials, these criteria apply only to the material prior to the addition of salt or chemicals. Material of a lesser hardness may be used on steep roads if it is the only effective option available.

- 4. Any political subdivisions responsible for maintaining any public road shall clean the center line and areas immediately adjacent to the travel lane. Cleaning shall commence under one or more of the following conditions:
 - a. When it has been determined by the Air Quality Division that the streets are sufficiently dry to commence street sweeping;
 - b. When it has been determined by the Air Quality Division that there is a fugitive emissions problem due to street deicing and traction materials.

Street cleaning will not be required on public roads with restricted travel, or when unusual weather or other circumstances prevent it. The political subdivision shall include in its compliance plan a street cleaning plan listing priority streets and schedules. The compliance plan is as described in Section 4.0.

- 5. Any political subdivisions maintaining any public roads shall water flush such roadways when it has been determined by the Air Quality Division that street deicing and traction materials are causing a fugitive emissions problem. This will be conducted after street cleaning. Street water flushing is not required if it endangers public safety or if water use restrictions are in effect. The political subdivision shall include in its compliance plan a water flushing plan.
- 6. All vehicles that are transporting fugitive dust emitting materials on public roads shall be covered with a tarp to reduce such emissions or must use a method that is equally effective in reducing such emissions.
- 7. Any material that is deposited, other than street deicing and traction materials, on any public roadway on which vehicular travel is not restricted, that could be reentrained as fugitive emissions shall be cleaned or removed within 24 hours of deposition. The cleaning or removal process shall be conducted so that minimal fugitive emissions are generated. Deposited materials shall be cleaned up by using a vacuum sweeper or other method pre-approved by the Air Quality Division. The use of a dry mechanical broom or compressed air is prohibited.
- 8. Cleaning of Paved Surfaces: Deposited materials shall be cleaned up by using a vacuum sweeper or manually sweeping up materials. Sufficient water shall be used to prevent or minimize fugitive dust during sweeping activities. The use of a dry mechanical broom or compressed air to clean up deposited materials is prohibited.
- **Reasonably Available Control Technology Requirements:** Any political subdivision responsible for maintaining public roads in the areas defined in Section 1.02 (1) shall provide for reasonably available control technology to prevent fugitive emissions from becoming airborne as described in Section 4.0.

6.0 EMISSION STANDARDS

6.01 Emissions Standards for Construction, Parking Lots or Continuous Operation Facility Sites:

1. Facility boundary standard: The transportation of visible fugitive emissions off the property of a construction, parking lot or continuous operation facility site for more than 10% of the time for any one hour period will be considered as an indication that the provisions of the construction permit, parking lot permit or compliance plan are not being complied with and shall cause a determination to be made of the source of the visible fugitive emissions and an opacity reading to be made at such sources. Visible fugitive emissions limitations specified in this paragraph shall be determined by a certified observer using Tennessee Visible Emission Evaluation

- Method (40 CFR 52.2220 Part A 73 Method 4), Visual Determination of Fugitive Dust Emission Crossing a Property Line, approved by EPA Fed. Reg. V52, No. 10, January 15, 1987, Page 1628.
- 2. Fugitive emissions source standard: A fugitive emissions source shall not have a density greater than that designated as twenty percent (20%) opacity. Exceedance of this standard shall be considered a violation of the provisions of the construction permit or compliance and cause a review of the construction permit, parking lot permit or compliance plan. Fugitive emissions limitations specified in this paragraph shall be determined by a certified observer using Tennessee Visible Emission Evaluation Method 1, (40 CFR 52.2220 Part A 50, 51 Method) Visual Determination of Opacity of Emission From Nontraditional Source, approved by the US EPA in Federal Register, Vol. 47, No. 235, December 7, 1982, page 54936, as amended, Federal Register Vol. 28, No. 51, March 15, 1983, page 10834, Federal Register Vol. 50, No. 78, April 23, 1985, page 15892; or by operation of equipment approved by the Air Quality Division that is known to produce equivalent or more accurate results.

No readings shall be made when wind velocity exceeds twenty (20) miles per hour during, or within thirty (30) minutes of the reading as determined by a qualified person, or by use of one or more anemometers at the site. Anemometers shall be used where practical. The property line of public or private rights-of-way through the construction or continuous operation facility site shall not be used for a measurement location.

7.0 ENFORCEMENT AND APPEAL

- 7.01 Notice of Violation Order for Corrective Action Included: The Air Quality Division has reason to believe that a violation of any provision of this ordinance has occurred, the Air Quality Division may cause written notice to be served upon the alleged violator or violators. The notice shall specify:
 - 1. The provision(s) of this ordinance alleged to be violated;
 - 2. The facts alleged to constitute a violation thereof.

The notice may include an order that necessary corrective action be taken within a reasonable time period.

The Air Quality Division shall execute or issue a written notice of violation and order to any person who violates any portion of this ordinance.

7.02 Penalties and Petition to Contest Notice of Violation: Any person violating any portion of this ordinance shall be subject to a fine not to exceed \$200.00. Each calendar day a violation occurs shall be considered a separate offense. Any person who wishes to contest a notice of violation or order requiring corrective action must request a hearing before the Air Quality Board within (15) days of receiving the notice of violation or it becomes final. A petition to contest a notice of violation or order requiring corrective action to the Air Quality Board shall be heard at its next regularly scheduled meeting in which a decision on the notice of violation shall be rendered. The Air Quality Board's decision may be appealed to the Commission in accordance with Section 7.03 (4).

7.03 Air Quality Board Appeal Procedures

1. General Provisions

- a. The Air Quality Board shall presume the Notice of Violation or order requiring corrective action is correct and proper.
- b. The violator shall bear the burden of proving it is more likely than not that the Notice of Violation or order requiring corrective action was improperly issued.
- c. The Air Quality Board may modify the Hearing Procedure set out in 7.03(2) prior to the start of any hearing. All parties shall be given at least five days notice of any proposed changes and the opportunity to comment on any procedural modifications. Any party may waive the notice requirement and consent to a modified hearing procedure prior to the start of a hearing if it appears that the times allotted will not be sufficient, and the modifications grant the parties additional time for argument.
- d. Upon receipt of a request for a hearing, the Air Quality Division shall schedule the hearing for the next regularly scheduled meeting and inform the violator of the date and time of the hearing. The violator shall also be given a copy of the provisions governing the appeal procedure.

2. Hearing Procedure

- a. The Air Quality Division staff shall briefly present to the Air Quality Board the circumstances that lead to the issuance of a Notice of Violation or order requiring corrective action. The staff shall be allotted five minutes for their presentation.
- b. The violator shall be allotted ten minutes to present its basis for appeal to the Air Quality Board.
- c. The Air Quality Division staff shall have ten minutes to reply to the violator's arguments.
- d. The violator shall have five minutes for rebuttal to the Air Quality Division staff's reply.
- e. The Air Quality Board may direct questions to the violator or to the Air Quality Division staff.
- f. The Chair of the Air Quality Board, may in its discretion, allot additional time to each party for additional comment after the Board members have completed questioning the parties.

3. Decision of the Air Quality Board

- a. At the completion of the hearing procedure set out in Section 7.03(2), the Chair shall declare the hearing complete. The Board shall then deliberate the merits of the appeal.
- b. The Chair may, in its discretion, accept additional comments from the parties.
- c. During the deliberation process, any member of the Board may make an appropriate motion regarding disposition of the appeal. If the motion is seconded, the standard practice for discussing and deciding motions shall apply
- d. Any motion regarding the disposition of an appeal shall require the support of a majority of the Board members present for the Hearing. The Chair shall not vote except in the case of a tie vote.

4. Appeal to the Commission

a. The violator may appeal any adverse decision of the Air Quality Board to the Commission.

- b. To initiate an appeal to the Commission, the violator must file with the County Auditor a written request for reconsideration of the Air Quality Board's action within fifteen days of the Air Quality Board's decision. The County Auditor shall include the request for reconsideration on the next Commission agenda and inform the violator of the date and time of the meeting.
- c. The violator may appear before the Commission and request that the decision of the Air Quality Board be reconsidered and a hearing be set by the Commission.
- d. If the Commission approves the request for reconsideration, it shall immediately set a hearing on the reconsideration for the next regularly scheduled Commission meeting.
- e. Failure of the applicant to appear and request reconsideration or failure to appear for the hearing on the appeal shall be deemed a waiver of the appeal and shall finalize the decision of the Air Quality Board.
- 7.04 Action After Expiration of Time For Appeal: When the time for appeal to the Air Quality Board has passed without an appeal of a Notice of Violation and Order issued under Section 7.01 or when the time for corrective action granted by the Air Quality Board pursuant to Section 7.06 has passed without completion of all corrective action, the Air Quality Division may take any action it deems necessary to prevent further violations of the this ordinance.
- 7.05 Recovery of Costs Incurred: All costs and expenses incurred by the Air Quality Division or other County staff in carrying out the provisions of Section 7.04 shall be billed to the property owner. If not paid in full within 30 days, the remaining amount due shall be assessed to the property where the violation occurred.
- 7.06 Time Allowed for Corrective Action in Air Quality Board Order: For any order issued as part of a notice or after proceedings under this ordinance, the Air Quality Board shall prescribe the date by which the violation shall cease and may prescribe timetables for necessary action in preventing, abating or controlling the implicated emissions or air pollution.
- 7.07 Remedy Not Exclusive: Nothing in this ordinance shall be construed to abridge, limit or otherwise impair the right of any person to damages or other relief on account of injury to persons or property, and to maintain any action or other appropriate proceedings for such relief.
- **7.08 Consent Agreement:** Nothing in this ordinance shall prevent the air quality division from notifying an alleged violator of violations and negotiating a consent agreement. Any consent agreement shall be approved by the Air Quality Board.
- 7.09 Voluntary compliance: Nothing in this ordinance shall prevent the Air Quality Division from making efforts to obtain voluntary compliance through warning, conferences, or any other appropriate means. However, the Air Quality Divisions shall not be obligated to make any such efforts and may proceed directly to available enforcement actions.
- 8.0 FEES:
- 8.01 Fees: Application fees for permitting services are payable to city of Rapid City and shall be collected by the Air Quality Division at the time an application is filed. The city of

Rapid City and county of Pennington County are exempt from paying fees. Fees administered by this office will be as follows:

- 1. Construction permit, for sites one to five acres: seventy-five dollars; for sites over five acres: one hundred dollars, one year permit renewal: twenty-five dollars;
- 2. Permits for paved parking lots larger than or equal to one acre: seventy-five dollars;
- 3. Permits for unpaved parking or storage lots larger than or equal to one acre: one hundred dollars;
- 4. Compliance plan for continuous operations: one hundred and fifty dollars.
- 5. Amendments to construction permits, parking lot permits or compliance plans: twenty five dollars.
- 6. Open burning permits: no charge.

Failure to submit the application and/or pay the permitting fee prior to the commencement of fugitive dust generating activities will result in a daily fine not to exceed two hundred dollars. Each day in which the application and/or payment is not received, is considered a separate offense, and separate fines will be assessed.

9.0 SEVERABILITY OF PROVISIONS AND APPLICATIONS

9.01 Severability of Provisions and Applications: If a part of this chapter is invalid, all valid parts that are severable from the invalid part remain in effect. If a part of this ordinance is invalid in one or more of its applications, the part remains in effect in all valid applications that are severable from the invalid application.

Dated this 23rd day of July 2002.

Pennington County Board of Commissioners

ATTEST:

Cindy Mohler, Deputy Auditor

First Reading: June 4, 1991 Second Reading: June 18, 1991 Published: July 3, 1991

Effective Date: July 23, 1991

First-Reading of Amendment: April 5, 1994 Second Reading: April 19, 1994 Published: May 5, 1994 Effective Date: May 25, 1994

First Reading of Amendment: January 2, 1996 Second Reading: January 16, 1996 Published: January 26, 1996 Effective Date: February 15, 1996 First Reading of Amendment: March 17, 1992 Second Reading of Amendment: April 7, 1992

Published: April 23, 1992 Effective: May 13, 1992

First Reading of Amendment: January 17, 1995 Second Reading: February 7, 1995 Published: February 22, 1995 Effective Date: March 14, 1995

First Reading of Amendment: June 3, 1997 Second Reading: June 17, 1997 Published: July 3, 1997 Effective Date: July 23, 1997 First Reading of Amendment: August 4, 1998 Second Reading: September 1, 1998 Published: September 16, 1998 Effective Date: October 6, 1998

First Reading of Amendment: September 5, 2000 Second Reading: September 21, 2000 Published: October 4, 2000 Effective Date: October 24, 2000

First Reading of Amendment: January 19, 1999

Second Reading: February 2, 1999 Published: February 17, 1999 Effective Date: March 9, 1999

First Reading of Amendment: May 28, 2002 Second Reading: July 23, 2002 Published: August 7, 2002 Effective Date: August 28, 2002