Dakota Canyon Market Place Rapid City, South Dakota

Planning Commission Members City Council Men and Women;

Attached are documents to assist in understanding the components of the Dakota Canyon Marketplace tax increment district.

These documents along with the project plan provided by the city staff will hopefully better inform you on the project, stimulate questions or comments, and add greater clarity to the project scope.

Of particular interest is the Wal-Mart site line development photo's and map. These photos were taken from the area in Enchanted Hills where 6 or 7 homes are directly impacted visually. I believe these are the only home owners which will be able to see the actual development in any close proximity. The photos depict the Wal-Mart store at the grade elevation it is to be constructed. This shows the store with the roof at approximately the elevation of Highway 16.

If you have questions r comments or would like more information please feel free to call.

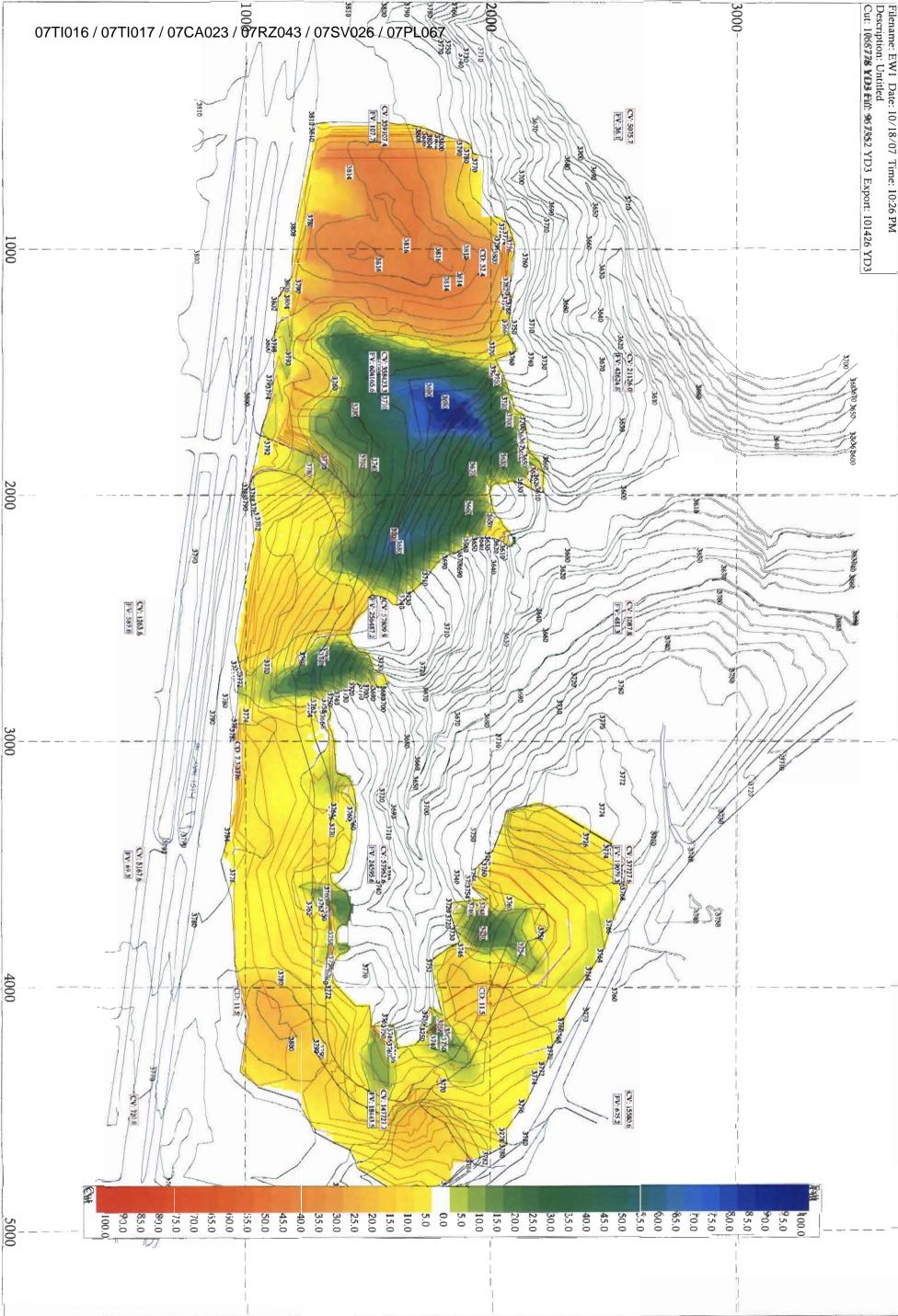
Cordially,

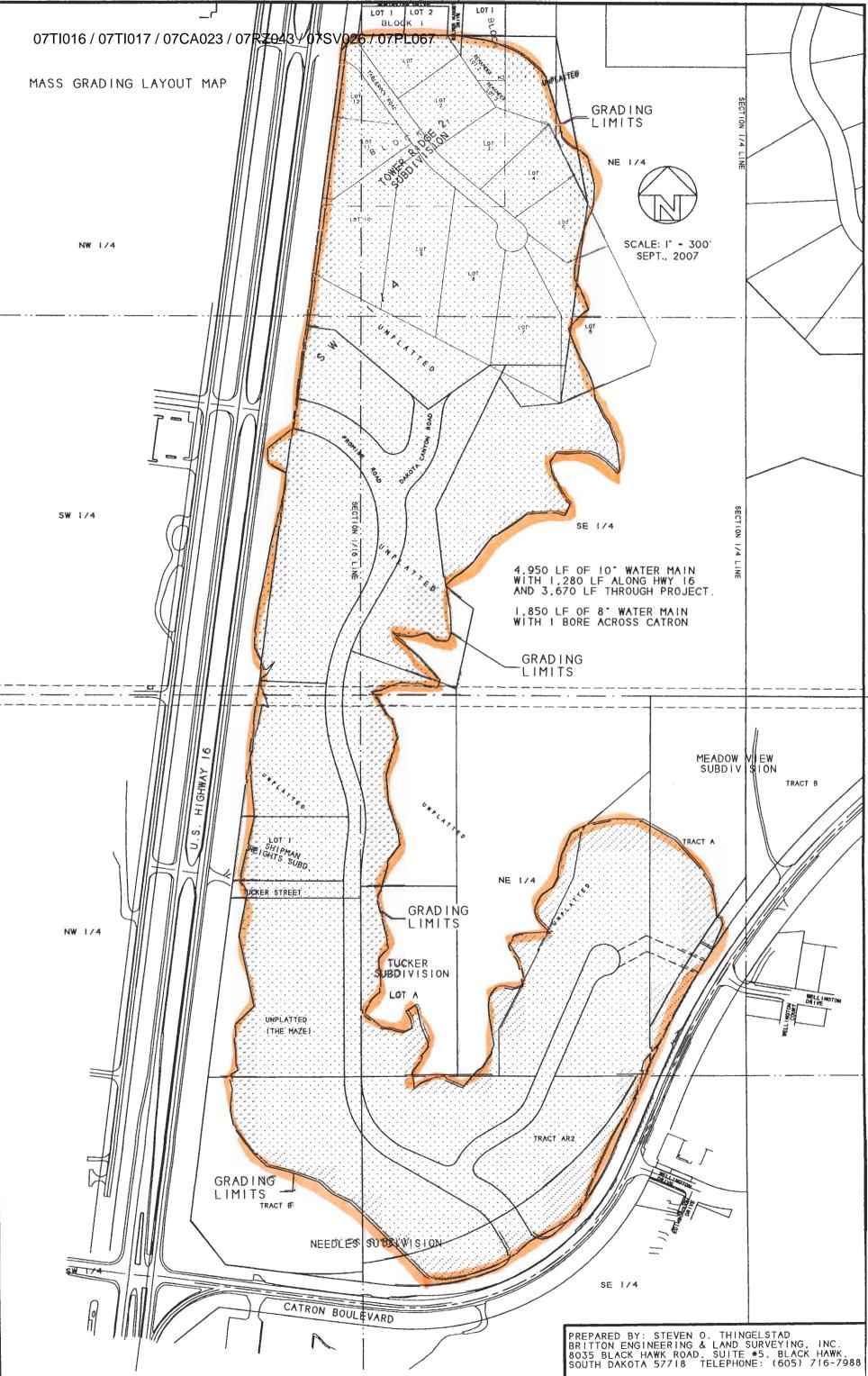
James Scull Jr. Project Manager

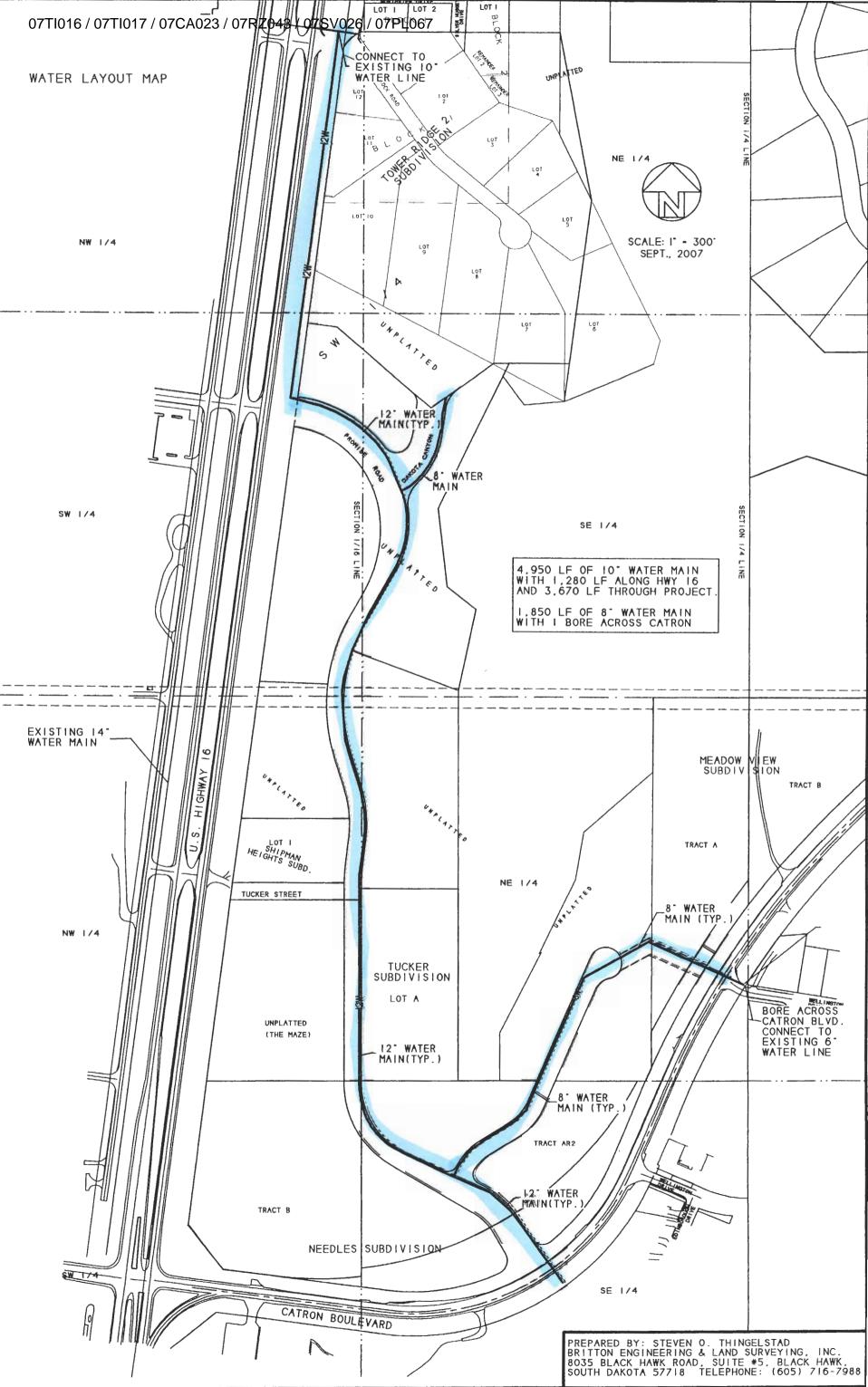
Dakota Canyon Market Place T I D Discussion October 22, 2007

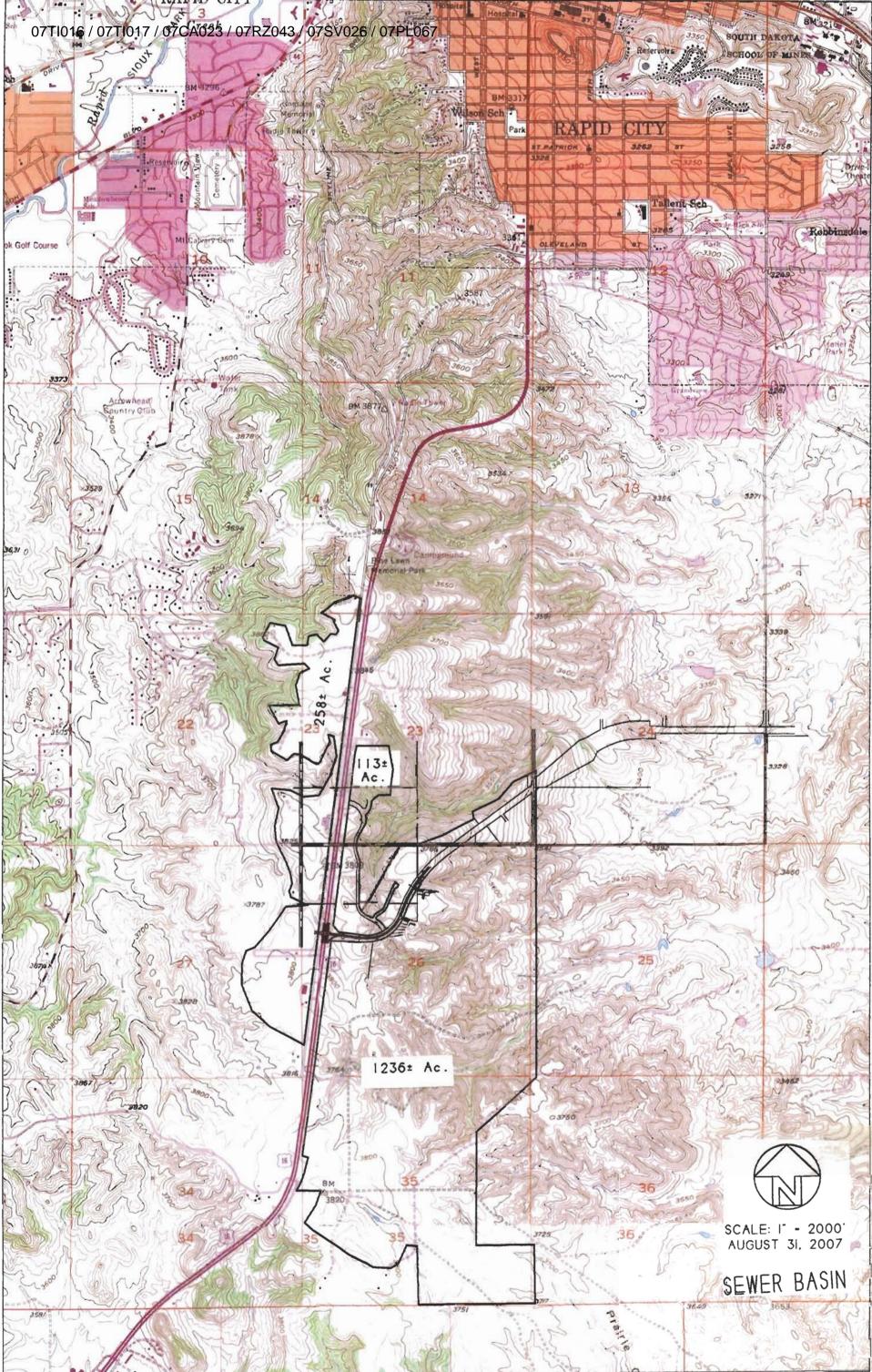
Exhibits as follows:

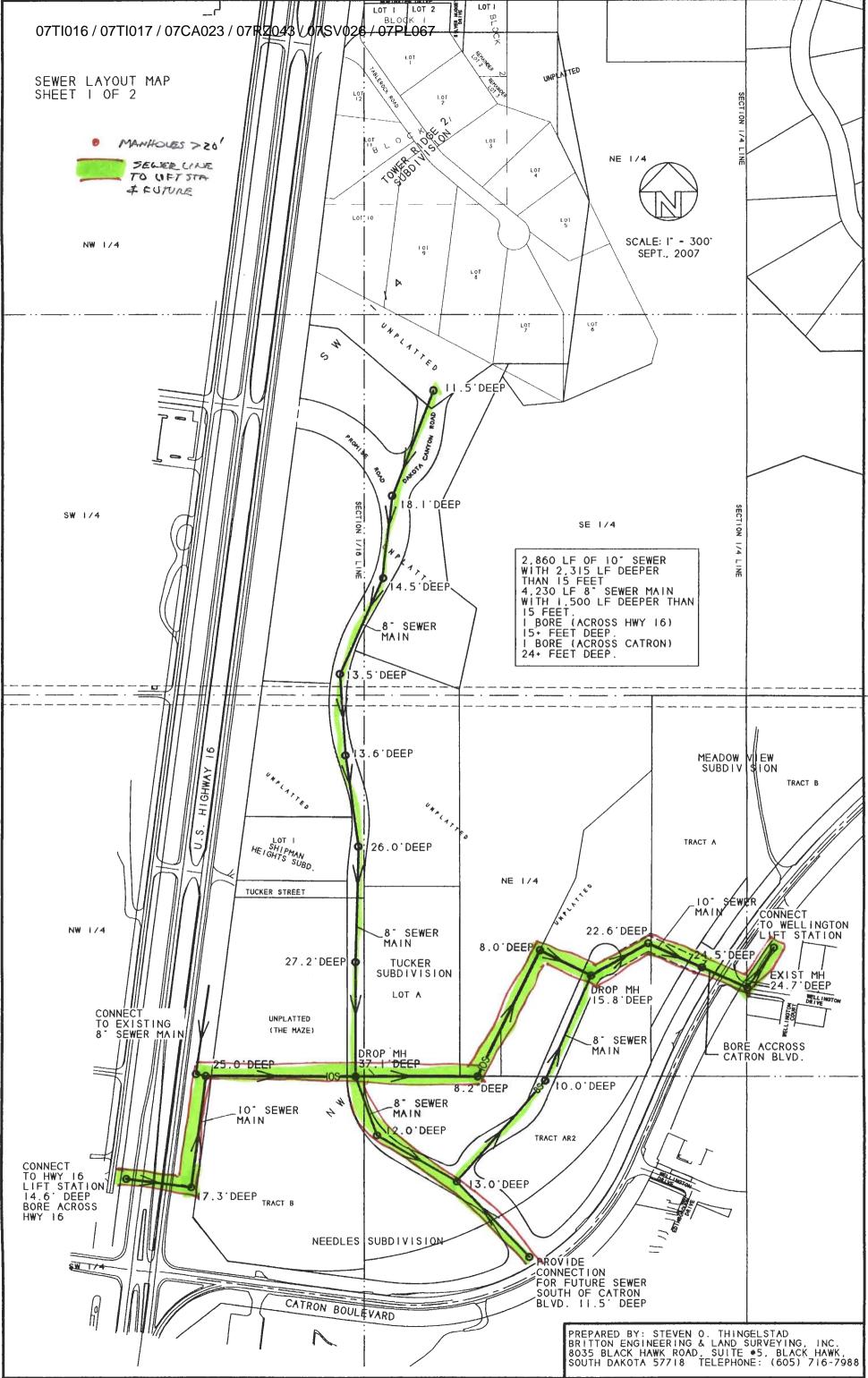
- Grading Maps Cut and Fill Color Rendering and Grading Location
- Water Line Map with Sizes
- Sewer District Map
- Project Sewer Line Map with Depths of the Sewers
- Catron Sewer Map
- Park Map
- Wal-Mart Site Line Development Photo and Map





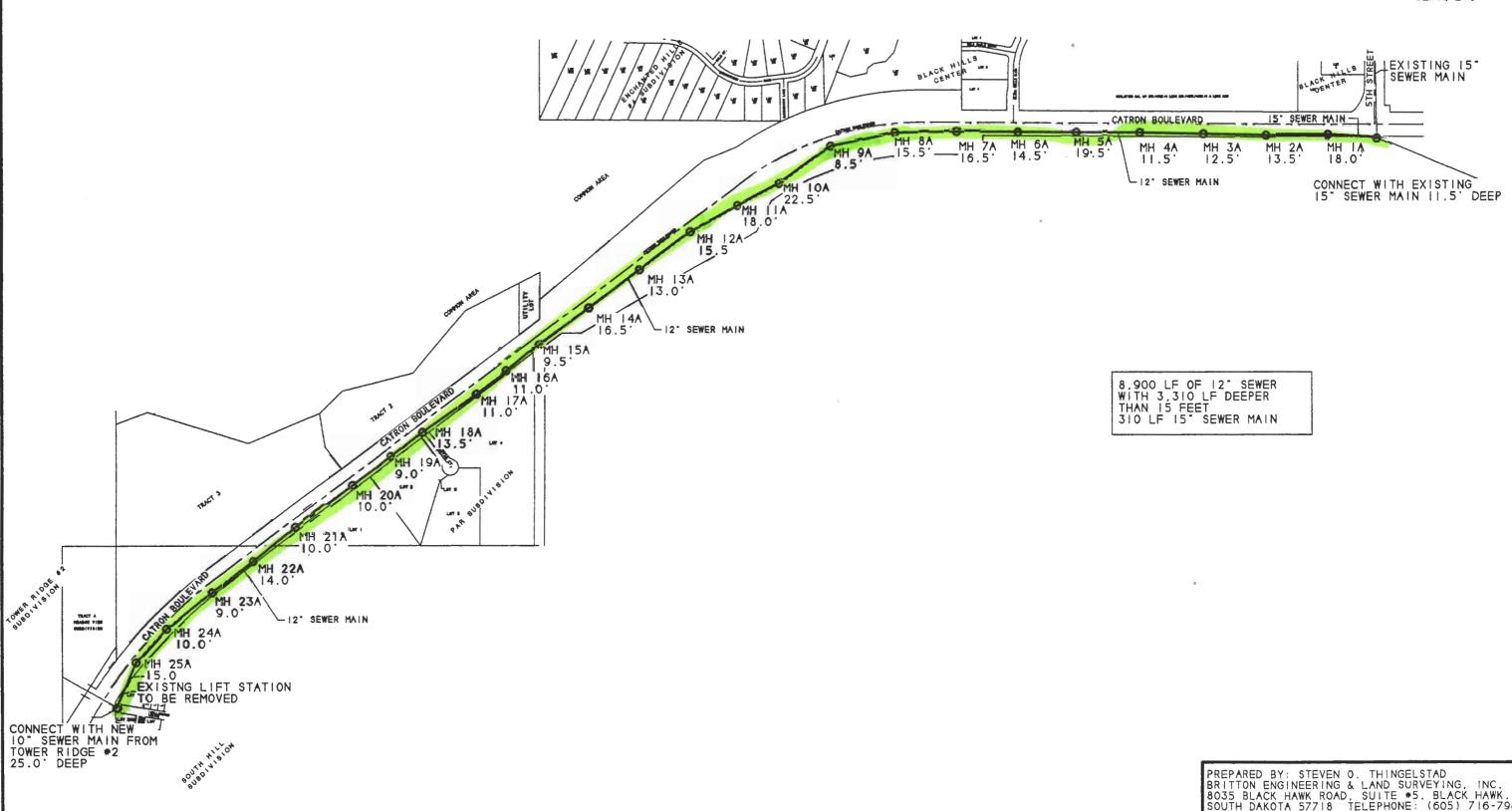








SCALE: 1" - 300" SEPT., 2007



Dakota Canyon Nature Preserve

Rapid City, South Dakota

PROJECT NO: RO1-299
FILE NAME: 0lu299-902
DATE: 9EPT. 5, 2001









